

Goshen Common Council

6:00 p.m. July 20, 2021 Regular Meeting

Council Chambers, Police & Court Building, 111 East Jefferson Street, Goshen, Indiana

Call to Order by Mayor Jeremy Stutsman

Pledge of Allegiance

Roll: Megan Eichorn (District 4) Julia King (At-Large) Jim McKee (District 1)

Doug Nisley (District 2) Gilberto Pérez, Jr. (District 5) Matt Schrock (District 3)

Council President Brett Weddell (At-Large) Youth Advisor Adrian Mora (Non-voting)

Approval of Minutes - July 6, 2021

Approval of Meeting Agenda

Privilege of the Floor

I. Resolution 2021-25 Fiscal plan for County Road 36 Annexation

II. Ordinance 5090 County Road 36 Annexation (2nd Reading)

III. Public Hearing – Ord. 5092 Additional Appropriations for the 2021 Budget

IV. Ordinance 5092 Additional Appropriations for the 2021 Budget (1st/2nd Readings)

Elected Official Reports

Adjournment



Minutes of the Common Council Regular Meeting of July 6, 2021

6:00 p.m. Council Chambers, Police & Court Building, 111 East Jefferson Street, Goshen, Indiana

Mayor Jeremy Stutsman called the meeting to order and led in the Pledge of Allegiance

Present: Megan Eichorn (District 4), Julia King (At-Large), Jim McKee (District 1),

Doug Nisley (District 2), Matt Schrock (District 3),

Council President Brett Weddell (At-Large)

Absent: Gilberto Perez, Jr. (District 5), Youth Advisor Adrian Mora (Non-voting)

Minutes of July 7, 2020, August 4, 2020, August 18, 2020, November 17,2020, December 7, 2020, June 1, 2021 and June 15, 2021 were presented.

King/Eichorn moved to accept the minutes as presented. Passed 6-0

Mayor Stutsman suggested changing the order of Items #4&5 with Items #1&2.

Weddell//Eichorn moved to approve the agenda as amended. Passed 6-0

Privilege of the Floor

No one spoke.

Public Hearing Ordinance 5089: Vacation of Public Ways in the City of Goshen, Indiana

No one spoke

Ordinance 5089: Vacation of Public Ways in the City of Goshen, Indiana

Weddell/Nisley moved for passage of Ordinance 5089 on 1st Reading.

Planning and Zoning Administrator Rhonda Yoder presented the Ordinance.



Hutsell provided background on the subdivision as it was likely never constructed or used. Stated LaCasa is the current owner of the property and plans to build a new house.

Voice Vote to pass Ordinance 5089 on 1st Reading. Passed 6-0

Weddell/Nisley moved for passage of Ordinance 5089 on 2nd and Final Reading.

Voice Vote to pass Ordinance 5089 on 2nd and Final Reading. Passed 6-0

Public Hearing: Public Hearing for the County Road 36 Annexation

Mayor Stutsman stated due to the fact Council Perez was absent, if need be he would be the deciding vote and would vote yes.

CEO of Keystone RV Jeff Reynolds from Granger, Indiana shared concern regard TIF districts and that there are current projects that need to be completed. Also spoke on the increased traffic issues. Added any new business is good but must be done in a proper order

Ted Dowel, Resident, shared concerns with the timing of the project and a proper traffic study must be done. Cited excessive traffic and speeding issues.

Chandler Elementary Teacher Mitch Roads suggested that another RV plant will assist in prioritizing diversify Goshen. Also shared concerns with traffic and flood zones. Added the new intermediate school recently flooded.

Goshen resident Marvin Bartel shared concerns on diversity in economy and another recession and added TIF district taxes should fund schools.

Pamela Weishaupt agreed diversity is important and shared concerns with traffic speed around kids and her horses.

Carol Metnisgouth listed issues with developing on TIFs and suggested ending the TIF system. Provided a definition of what a TIF is and encouraged growth that would represented Goshen residents.

Carol Bixler suggested before any decision is made to do a traffic study and spoke on a turn lane to close to an intersection.

Steve Salisbury provided pictures of past floods and asked if that was why the developed land would be raised 5-6 feet. Concerned with where the water would go. Also expressed concerns with traffic.

Goshen resident expressed his concerns with how the council votes and suggested they do not follow laws or have the city's best interest in mind.



Keystone RV Chief Operating Officer David Chupp suggested looking at the Lippert Components TIF district and borrowing revenue from other TIF districts. Stated TIF districts should be self-funding. Added that the Redevelopment Commission holds a lot of power.

Resolution 2021-25: Fiscal Plan for County Road 36 Annexation

Weddell/Nisley moved for passage of Resolution 2021-25.

Redevelopment Project Manager Becky Hutsell presented Resolution 2021-25.

Hutsell stated a traffic study is in process, however County Road 31 is not in Goshen's jurisdiction and if the Annexation does not occur, the study will not be finished. Also stated at this time there are no proposed developments however a subdivision is a possibility. Hutsell acknowledged that flooding is an issue and a goal is to capture the Stormwater in 20 acre retention ponds and release is slowly into the creek when it allows. Added that the land must be brought into the City's jurisdiction first. Hutsell reminded residents that this is only a 1st Reading.

Goshen resident asked if any plans were in place to protect the ground and soil from an possible waste contamination.

Stegellman explained the Level 5 Erosion Control Permit and how it will protect the development.

Eichorn raised an issue of lack of housing. Hutsell responded that is a known issue.

Eichorn/King moved to table Resolution 2021-25. Passed 4-3

Eichorn: Yes
King: Yes
McKee: No
Nisley: No
Schrock: No
Weddell: Yes
Mayor Stutsman: Yes

Ordinance 5090: County Road 36 Annexation (1st Reading Only)

Weddell/Nisley moved for passage of Ordinance 5090 on 1st Reading.

Weddell stated no residential areas in section will be annexed. Weddell stated it is unique that the developer is funding a majority of the project and this will encourage smaller business to build on the developed land.



King expressed that the public input weighs heavy and is not convinced the annexation will bring diversification. Added create more homes is important.

Property Developer Ryan Duaites stated he understands residents' concerns. Added that 163 acres opens room for possibility. Added the traffic study is expected to be done in a few weeks. Stated he did offer to purchase homes in the area of the annexation.

Goshen resident expressed that the constant construction is not what is best for Goshen Residents and how traffic is excessively heavy.

Resident Colin Deckit and Keystone employee agreed that traffic and flooding must be addressed first. Added that increased traffic is turning away possible developers.

Hutsell stated the traffic study is due to be done by the end of the month.

Discussion on future possibilities of the development and TIF districts continued.

Mayor Stutsman added that no full flood design or traffic study will be completed unless the project moves forward due to the cost of the study.

Stegelmann stated the 2nd reading must be 14 days after the 1st if the Council were to table the ordinance to a later meeting.

Voice Vote to pass Ordinance 5090 on 1st Reading. Passed 4-1, 1 Pass

Eichorn: Pass
King: No
McKee: Yes
Nisley: Yes
Schrock: Yes
Weddell: Yes

Ordinance 5091:

An Ordinance of the City Council of the City of Goshen, Indiana, Relating to

Proactive Investigative Funds

Weddell/Eichorn moved for passage of Ordinance 5091 on 1st Reading.

City Attorney Bodie Stegelmann explained Ordinance 5091 designated a new item.

Chief of Police Jose' Miller explained how this ordinance would assist the Goshen Police Department

Voice Vote to pass Ordinance 5091 on 1st Reading. Passed 6-0



Weddell/McKee moved for passage on 2nd and Final Reading.

Voice Vote to pass Ordinance 5091 on 2nd and Final Reading. Passed 6-0

Resolution 2021-19: City of Goshen Government Operations Climate Action Plan

Weddell/King moved for passage of Resolution 2021-19.

Weddell thanked the local youth for their work and suppling information to the public.

Mayor Stutsman reminded residents that the Climate Action Plan will be a living document and change as technology changes.

Environmental Resilience Director Aaron Sawatsky-Kingsley shared data collected on the carbon monoxide emissions the city emits.

Eichorn expressed concern on voting on this subject when the Annexation previously discussed would cut down numerous trees. Expressed she was excited for this plan.

Abby Cardy, Katie Batson, Asia Adkins, Ashley Garcia, Ariana Perez Jr., and Jamie Webb, local youth advisors and Goshen residents, shared the work they have put in and ways the plan can improve Goshen. Shared strategy and information they have gathered and goals for the future

Residents shared concerns on if this plan would negatively affect the Police Department, prevent flooding, and contradictions related to the Annexation. Also expressed concern on waste produced from the energy saving products.

Weddell explained that the plan currently affects City operations only. If the plan is successful, local residents and businesses can be shown ways to change.

Voice Vote to pass Resolution 2021-19. Passed 6-0

.

Elected Official Reports

King: Disc golf opening.

Weddell: Traffic emissions and speeding and no Redevelopment meeting.

Nisley: No recent Aviation meeting, no hint at secret information.

Schrock: Park Board Meeting, Allan Kauffman Park renamed to Mill Street Park at the request of Allan Kauffman. Chamberlain Neighborhood Association and East Goshen Neighborhood Association events.



Mayor Stutsman: Discussed issues with purchasing vehicles this year for the 2022 and 2023 budget years. Estimated amount is \$1.5 million and will be put towards purchasing 5 new cruisers for the Police Department, 2 snow plows and other vehicles for various departments.

Nisley/Eichorn move	d to adjourn. Passed 6-0
Meeting Adjourned 8:0	9 p.m.
APPROVED:	Jeremy P. Stutsman, Mayor of Goshen
ATTEST:	Richard R. Aguirre, Goshen City Clerk-Treasurer

COUNCIL RESOLUTION 2021-25

Fiscal Plan for County Road 36 Annexation

WHEREAS the Goshen Common Council proposes to annex to the City of Goshen the real estate generally located on the north and south side of County Road 36, west of County Road 31 and east of the railroad. This area is identified as the "County Road 36 Annexation Area"; and

WHEREAS pursuant to Indiana Code § 36-4-3-3.1, the city has developed a written fiscal plan establishing a definite policy to provide city services to the County Road 36 Annexation Area, a copy of which is attached to this resolution.

NOW, THEREFORE, BE IT RESOLVED that the Goshen Common Council approves and adopts the Fiscal Plan for the County Road 36 Annexation Area attached to and made a part of this resolution.

PASSED by the Goshen Common Council on July	, 2021.
	Presiding Officer
•	
Attest:	
Richard R. Aguirre, Clerk-Treasurer	
PRESENTED to the Mayor of the City of Goshen on Ju	aly, 2021, at a.m./p.m.
	D' 1 1D A ' CL 1 T
	Richard R. Aguirre, Clerk-Treasurer
APPROVED and ADOPTED on July, 2021.	
	I D. C
	Jeremy P. Stutsman, Mayor

Fiscal Plan for County Road 36 Annexation

INTRODUCTION

The fiscal plan documents the municipal services the City of Goshen will deliver to the County Road 36 Annexation Area ("Annexation Area"), when the Annexation Area will start to receive the municipal services, and the city's capacity to deliver those municipal services to the Annexation Area. The fiscal plan provides cost estimates for the services and infrastructure to be furnished to the Annexation Area, together with the methods of financing the costs for the services and infrastructure.

The Annexation Area is covered by a Development Agreement with Last Dance, LLC (Last Dance) dated June 16, 2021. A copy of the Development Agreement is attached as Exhibit F. This agreement includes a waiver by Last Dance and any successor in interest to Last Dance's right to remonstrate against the annexation of the real estate into the City of Goshen. This waiver applies to all tracts of real estate within the Annexation Area.

The property owners of all real estate within the Annexation Area have submitted a Petition for Annexation into the City of Goshen and requested the Goshen Common Council adopt an ordinance to annex the real estate. This annexation is proceeding under the provisions of Indiana Code § 36-4-3-5.1.

The effective date of the annexation of the real estate will be thirty (30) days after the adoption of the annexation ordinance, publication of the notice of adoption, and upon the filing and recording of the ordinance pursuant to Indiana Code § 36-4-3-22(a).

ANNEXATION AREA

Location, Description, Size and Contiguity

The Annexation Area is generally located along both the north and south sides of County Road 36, west of County Road 31 and east of the railroad. This area is depicted on the map attached as Exhibit A, and more particularly described in Exhibit B. The Annexation Area is approximately 163 acres, and consists of the five parcels of real estate listed in Exhibit D. The Annexation Area also includes any public highway and rights-of-way of the public highway that are contiguous to the real estate depicted in Exhibit A and described in Exhibit B to the extent required by Indiana Code § 36-4-3-2.5.

Approximately 36% of the aggregate external boundaries of the Annexation Area are contiguous with the corporate boundaries of the City of Goshen.

Land Use and Demographics

The Annexation Area consists of undeveloped agricultural real estate with no population. The real estate is planned to be developed as an industrial land use.

The Annexation Area is currently under the planning and zoning jurisdiction of Elkhart County. The area is zoned A1C Agricultural District. Upon annexation into the city, the Annexation Area will be zoned as M-1 Industrial District (Light Industrial).

Assessed Valuation

The current assessed valuation of all real estate in the Annexation Area (as of January 1, 2021) is included in the parcel information set forth in Exhibit D. The total assessed valuation is \$202,900. Once development occurs on the real estate, the assessed valuation will increase significantly.

Tax Rates and Estimated Tax Bill

The 2020 pay 2021 Elkhart County gross tax rates for Elkhart Township and Goshen City, Elkhart Township are set forth in Exhibit C. The 2020 pay 2021 Goshen City, Elkhart Township tax rate is \$3.6811 per \$100 of assessed valuation, of which \$1.4657 per \$100 of assessed valuation is the City of Goshen's tax rate.

The estimated change in a tax bill following the effective date of annexation is set forth in Exhibit E.

Tax Abatements

There are no property tax abatements adopted under Indiana Code § 36-4-3-8.5 for the Annexation Area.

Township Debt

The Annexation Area is part of Elkhart Township. To the extent required by Indiana Code § 36-4-3-10, the city is liable for any indebtedness of Elkhart Township in the same ratio as the assessed valuation of the property in the Annexation Area bears to the assessed valuation of all property in Elkhart Township as shown by the most recent assessment for taxation before the annexation. It is not believed that Elkhart Township has indebtedness for which the assessed property in the city is not already liable; however, if this assumption is incorrect, the city will fulfill its statutory obligation.

Common Council District

The Annexation Area will be assigned to Goshen Common Council District Five.

MUNICIPAL SERVICES

The following information includes the municipal services that will be provided to the Annexation Area. This section also includes the plan for the organization and extension of these services, the estimated costs to the city to provide the services, and the methods of financing the planned services.

The city is committed to providing municipal services to the Annexation Area in the same manner and scope as those services are provided to other areas of the city of a similar nature.

Capital services, such as public streets, sewer mains, and water mains and stormwater retention will be provided as detailed in the Development Agreement. Noncapital services, such as police protection, fire protection, and street and road maintenance will be provided to the Annexation Area within ninety (90) days of the effective date of annexation.

Street Improvements and Maintenance

This Annexation Area will add approximately one-quarter mile (1,321 feet) of County Road 36 to the city's street system and less than a mile of new streets within the annexation area.

The street improvements will be paid from bond proceeds issued by City of Goshen and purchased by the Developer. The bond proceeds will be used to construct new public streets and install traffic control devices, but there will be no capital cost to the city from existing funding sources for the street improvements in the annexation area. The funding for the new improvements will be generated only by new TIF revenues. Since the streets will be new, no significant maintenance within the first four years of the annexation is likely. The bond is to be paid solely by TIF revenues generated by new buildings constructed in the annexation area.

The estimated annual maintenance cost of providing services to the Annexation Area is based the additional street centerline miles in the Annexation Area multiplied by the Street Department's average annual cost per mile to provide service. The city's approximate annual cost to provide street maintenance services is \$23,740 per mile. The estimated annual maintenance cost to the Annexation Area is \$5,935 except that since the new street improvements will be new or newly repaired the average cost for the next four (4) years will likely be substantially below the projected cost.

Estimated Capital Cost:	\$0
Estimated Annual Maintenance Cost:	\$5.935

Sidewalks

Any public sidewalks to be added within the Annexation Area will be paid from bond proceeds issued by the City of Goshen and purchased by Developer. The bond is to be paid by solely from TIF revenues generated by the new buildings constructed in the annexation area.

Since any sidewalks will be new construction, no maintenance within the first four years of the annexation is likely.

Estimated Capital Cost:	\$0
Estimated Annual Maintenance Cost:	\$0

Water and Sewer Mains

<u>Public Water Mains</u>. The public water mains will be extended from their current location on College Avenue east to County Road 31, south to County Road 38 and west to tie in to the existing water main at Century Drive. This portion of the public water mains will be paid from existing TIF funding from the Southeast Consolidated TIF. A separate public water main loop will be constructed within the development west of the parcels to be annexed on the north side of County Road 36 and these public water mains will be paid from bonds to be solely funded from new TIF funds generated by the proposed project or from Last Dance.

Any building water lines required to connect any building to the public water main will be constructed at the sole expense of Last Dance.

The maintenance of the public water mains and public fire hydrants will be the responsibility of the Water and Sewer Department. Any maintenance that may be required will be paid from the water revenues generated from user fees.

<u>Public Sewer Mains</u>. The public sewer mains will be extended from their current location on College Avenue to the east boundary of the Annexation Area. Sewer mains along College Avenue will be funded by bond proceeds which will be repaid solely from new TIF revenues generated by the new

development west of the parcels to be annexed on the north side of County Road 36 or from the Developer. Any building sewer lines required to connect any building to the public sewer main will be constructed at the sole expense of the Developer.

The maintenance of the public sewer mains will be the responsibility of the Water and Sewer Department. Any maintenance that may be required will be paid from the sewer revenues generated from user fees. Since the water mains are new construction, little maintenance can be expected within the first four (4) years.

Estimated Capital Cost:	\$0
Estimated Annual Maintenance Cost:	\$0

Storm Water Drainage

Storm water drainage will be constructed on real estate easements to be established by Last Dance, LLC as part of the subdivision process and donated to the City. The construction of the stormwater retention area will be funded by the Southeast Consolidated TIF revenues.

The Storm Water Management Department oversees and enforces the city's storm water ordinances to ensure that storm water drainage complies with local, state and federal laws. There should be no additional cost to provide maintenance services to the Annexation Area in the first four (4) years since the stormwater retention or detention area is new construction.

Estimated Capital Cost:	\$0
Estimated Annual Maintenance Cost:	\$0

Police Services

The Police Department will provide police services to the Annexation Area within ninety (90) days of the effective date of the annexation. Police patrols, traffic enforcement, detection and apprehension of criminal offenders, preservation of public peace and civil order, and emergency responses will be part of the services the city will offer to the Annexation Area. Calls for service are dispatched by the Elkhart County Dispatch Center. Police service and response times to this area can be expected to be comparable and consistent with those services provided in other similarly situated areas of the city.

The city does not anticipate any significant need for additional personnel and equipment or an increase in annual operating costs to provide police services to the Annexation Area. The estimated annual operating cost of providing police services to the Annexation Area will be based on the additional number of parcels in the Annexation Area. The Police Department's average annual cost per parcel to provide service is \$470. The estimated annual operating cost to provide police services to the Annexation Area based on five (5) additional parcels is \$2,350.

The costs of police protection services are paid from the city's general fund. Certain capital expenses may be paid from the cumulative capital development fund, or the cumulative building, remodeling, and police radio equipment fund.

Estimated Capital Cost:	\$0
Estimated Annual Operating Cost:	\$2,350

Fire and Ambulance Services

The Fire Department will provide combined fire protection and ambulance services to the Annexation Area within ninety (90) days of the effective date of the annexation. Fire protection, suppression, inspection and prevention services, as well as emergency rescue and ambulance services will be part of the services the city will offer to the Annexation Area. Calls for service are dispatched by the Elkhart County Dispatch Center. The services and response times to the Annexation Area can be expected to be comparable and consistent with those service provided in other areas of the city.

The city does not anticipate any significant need for additional personnel and equipment or an increase in annual operating costs to provide fire and ambulance services to the Annexation Area. The estimated annual operating cost of providing fire and ambulance services to the Annexation Area will be based on the additional number of parcels in the Annexation Area. The Fire Department's average annual cost per parcel to provide service is \$430. The estimated annual operating cost to provide fire and ambulance services to the Annexation Area based on five (5) additional parcels is \$2,150.

The costs for fire and ambulance services are paid from the city's general fund and ambulance user fees. Certain capital expenses may be paid from the cumulative capital development fund, or the cumulative building, remodeling, firefighting radio equipment fund.

Estimated Capital Cost:	\$0
Estimated Annual Operating Cost:	\$2,150

Solid Waste Collection and Disposal Services

The city privately contracts to provide solid waste collection and disposal services to residential buildings with four (4) or fewer dwelling units per building. Since the Annexation Area is undeveloped and will be non-residential once developed, City will not provide solid waste collection and disposal services to the Annexation Area.

Estimated Capital Cost:	\$0
Estimated Annual Service Cost:	\$0

Parks and Recreation

All residents have access to various city park facilities, such as the swimming pool, bicycle trails, baseball diamonds, volleyball courts, pavilions and picnic facilities. The Parks and Recreation Department also provides several other recreational programs and activities throughout the year, some of which are offered for a fee. Some programs, such as day camp and pool admission charge non-residents a slightly higher fee than residents. These services are already available to the Annexation Area. There will be no additional capital cost or operating cost to provide parks and recreation services to the Annexation Area.

Estimated Capital Cost:	\$0
Estimated Annual Operating Cost:	\$0

Administrative Services

All governmental administrative services from the various city departments and offices will be available to the Annexation Area upon the effective date of annexation and will be comparable and consistent with those services provided to other areas of the city. Such services include, but are not limited to the Mayor's Office, Clerk-Treasurer's Office, Building Department, Planning and Zoning Department, Engineering Department, Stormwater Management and Code Enforcement. The estimated annual operating cost of providing services to the Annexation Area will be based on the additional number of parcels in the Annexation Area. The city's average annual cost per parcel to provide service is \$620. The estimated annual operating cost to provide services to the Annexation Area based on five (5) additional parcels is \$3.100.

The costs for administrative services will be paid from the city's general fund, local option income taxes, cumulative funds, user fees, and other funds as appropriate.

Estimated Capital Cost: \$0 Estimated Annual Operating Cost: \$3,100

FISCAL IMPACT

Revenues

Revenues to the City of Goshen change directly because of changes in the assessed valuation that result from the annexation, or indirectly because the distribution methods used for particular revenues that take into account factors such as share of levy, population, or road mileage. The change in the city's property tax revenues or levy will affect the distribution of local option income taxes. The following information includes the taxes that will be affected by the proposed annexation.

<u>Property Taxes</u>. The principal source of revenue for the city is through local property taxes. Property tax revenues collected in the current year are based on the assessment of the real estate as of the assessment date of the previous year. Since the effective date of annexation will not be until after the end of 2021, the city will not receive any property tax revenues from the Annexation Area until 2023. No significant revenue from property taxes will be realized until the year after construction of the buildings on the annexation area. No increase from real estate taxes can be expected until at least 2024.

<u>Local Option Income Tax</u>. County-wide local option income taxes are paid by income-earning residents of Elkhart County and by individuals who work in Elkhart County and live in a county that has not elected to impose any form of local option income tax. The amount of local option income tax revenues the city can expect to receive from the county will not be estimated in this analysis due to the complexity of the distribution formula and the county-wide variables that can affect the distribution of these revenues.

<u>Fuel Taxes</u>. The State of Indiana distributes a portion of the revenues collected from the various fuel taxes to local units. Fuel taxes distributed to the motor vehicle highway fund are allocated according to a formula based on population, road mileage and vehicle registrations. Fuel taxes distributed to the local roads and streets fund are allocated according to a formula based on population and the ratio of total city road mileage to county road mileage. The amount of fuel tax revenues the city can expect to receive will not be estimated in this analysis since the population figures used to determine the distribution are based on the 2021 census figures and should have limited impact on the Annexation Area.

<u>Cigarette and Tobacco Products</u> Taxes and Alcoholic Beverage Taxes. The State of Indiana distributes to cities and towns a portion of the cigarette and tobacco products tax revenues collected, as well as a portion of the alcoholic beverage tax revenues collected. This distribution is according to a formula that is based on population. As with revenues received from fuel taxes, the amount of cigarette and tobacco products tax revenues and alcoholic beverage tax revenues the city can expect to receive will not be estimated in this analysis since the population figures used to determine the distribution are based on the 2021 census figures.

Storm Water User Fees. An annual storm water user fee is assessed on every residential and non-residential parcel of real estate within the City of Goshen which directly or indirectly contributes to the city's storm water system. This user fee, which funds the city's Storm Water Management Department, pays for the regulation, planning, operation, maintenance, repair, replacement, and improvement of the city's existing and future storm water system. The amount of revenues to be received by the city is calculated based on the assigned equivalent residential unit (ERU) for each parcel of real estate containing impervious area. Although the city will receive additional storm water user fees from parcels annexed, the amount of storm water user fees the city can expect to receive will not be estimated in this analysis due to the complexity of determining the ERU for each non-residential parcel within the Annexation Area.

Expenditures

It is estimated that within the first four years following the effective date of the annexation, the City of Goshen will have no capital costs except those costs to be part by existing funds in the Southeast Consolidated TIF. The remaining initial costs are covered by Developer bond proceeds. No annual maintenance/operating costs through 2024 should be included since projects will be new construction. City is committing to use Tax Increment Financing Funds from the Southeast Consolidated TIF to fund the construction of storm water retention facilities and water main loop. These two projects will benefit the annexation area and, to a greater extent, other real estate.

Summary and Conclusion

The City will begin providing services to the Annexation Area on or about January 1, 2023.

The estimated cost of providing services to the Annexation Area is minimal.

This City will likely not begin receiving property taxes until at least the 2023 pay 2024 tax year. It is anticipated that the city will receive secondary revenue sources as a result of this annexation. Secondary revenue sources such as local option income tax distributions, fuel taxes, cigarette and tobacco products taxes and alcoholic beverage taxes, storm water user fees, and any other user fees are not fully reflected in this analysis.

In conclusion, essential municipal services can be made available to the Annexation Area, and the City of Goshen is physically and financially able to provide those municipal services to the Annexation Area. The annexation of this area is a logical extension of the city's corporate boundaries, and this area is needed and can be used for the continued development and managed growth of the City of Goshen.

EXHIBIT A

Map of County Road 36 Annexation Area

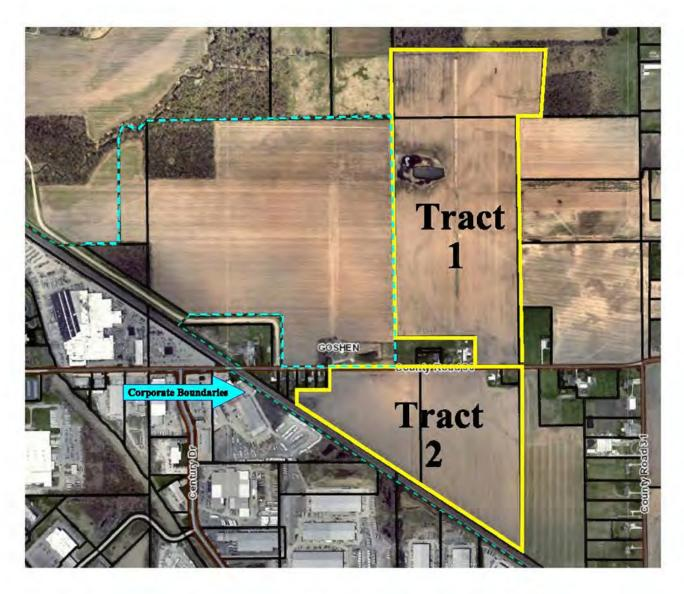


EXHIBIT B

County Road 36 Annexation Area Described

TRACT 1 (Parcel Numbers 20-1 1-13-200-005.000-014 and 20-11-13-400-006.000-014)

A PART OF THE NORTHEAST AND SOUTHEAST QUARTERS OF SECTION 13, TOWNSHIP 36 NORTH, RANGE 6 EAST, ELKHART TOWNSHIP, ELKHART COUNTY, INDIANA, SURVEYED BY RONNIE L. JUSTICE, REGISTRATION NUMBER 80900004, WITH ADVANCED LAND SURVEYING OF NORTHERN INDIANA INC., AS SHOWN ON PROJECT NUMBER 201101 CERTIFIED ON NOVEMBER 3, 2020, AND BEING MORE PARTICULARLY DESCRIBED AS FOLLOWS (BEARINGS IN THIS DESCRIPTION ARE BASED ON THE SOUTH LINE OF THE SOUTHEAST QUARTER OF SAID SECTION 13 HAVING A BEARING OF NORTH 89 DEGREES 39 MINUTES 12 SECONDS EAST); COMMENCING AT A HARRISON MONUMENT MARKING THE SOUTHWEST CORNER OF THE SOUTHEAST QUARTER OF SECTION 13, TOWNSHIP 36 NORTH, RANGE 6 EAST; THENCE NORTH 00 DEGREES 22 MINUTES 23 SECONDS WEST WITH THE EAST LINE OF A TRACT OF LAND CONVEYED TO RYAN THWAITS AND LARRY SCHROCK IN ELKHART COUNTY DEED RECORD 2020-11865, A DISTANCE OF 320.49 FEET TO A #5 REBAR FOUND AT THE POINT OF BEGINNING OF THIS DESCRIPTION; THENCE NORTH 00 DEGREES 22 MINUTES 23 SECONDS WEST WITH SAID LINE, A DISTANCE OF 2327.58 FEET TO A THREE QUARTER INCH REBAR FOUND AT THE NORTHWEST CORNER OF THE SOUTHEAST QUARTER OF SAID SECTION 13 AND BEING THE SOUTHEAST CORNER OF A TRACT OF LAND CONVEYED TO VERNON AND WANDA SCHLABACH IN ELKHART COUNTY DEED RECORD 2017-07742; THENCE NORTH 00 DEGREES 28 MINUTES 34 SECONDS WEST, WITH THE EAST LINE OF SAID SCHLABACH LAND, A DISTANCE OF 732.81 FEET TO A THREE QUARTER INCH REBAR AT THE SOUTHWEST CORNER OF A TRACT OF LAND CONVEYED TO DANA L. MILLER IN ELKHART COUNTY DEED RECORD 93003206; THENCE NORTH 89 DEGREES 29 MINUTES 51 SECONDS EAST WITH SAID MILLER LAND, A DISTANCE OF 1607.17 FEET TO A REBAR; THENCE SOUTH 03 DEGREES 14 MINUTES 28 SECONDS WEST, WITH SAID MILLER LAND, A DISTANCE OF 739.44 FEET TO A REBAR WITH CAP STAMPED BRADS-KO ON THE NORTH LINE OF A TRACT OF LAND CONVEYED TO SPRINGVIEW LAND HOLDINGS, LLC IN ELKHART COUNTY DEED RECORD 2019-06807; THENCE SOUTH 89 DEGREES 40 MINUTES 59 SECONDS WEST, WITH THE NORTH LINE OF SAID LAND, A DISTANCE OF 247.27 FEET TO A REBAR; THENCE SOUTH 00 DEGREES 25 MINUTES 47 SECONDS EAST, WITH THE WEST LINE OF SAID LAND, A DISTANCE OF 2021.27 FEET TO A REBAR WITH CAP STAMPED PCB AT THE NORTHWEST CORNER OF A TRACT OF LAND CONVEYED TO MOLAR MANAGEMENT, LLC IN ELKHART COUNTY DEED RECORD 2020-22405; THENCE .SOUTH 00 DEGREES 42 MINUTES 10 SECONDS EAST, WITH THE WEST LINE OF SAID LAND, A DISTANCE OF 626.09 FEET TO A SURVEY MARK SPIKE ON THE SOUTH LINE OF SAID SOUTHEAST QUARTER; THENCE SOUTH 89 DEGREES 39 MINUTES 12 SECONDS WEST, ALONG THE SOUTH LINE OF SAID SOUTHEAST QUARTER, A DISTANCE OF 472.08 FEET TO A SURVEY MARK SPIKE AT THE SOUTHEAST CORNER OF A TRACT OF LAND CONVEYED TO TRI-COUNTY LAND TRUSTEE CORPORATION IN ELKHART COUNTY DEED RECORD 2013-06108; THIENCE NORTH 00 DEGREES 20 MINUTES 44 SECONDS WEST WITH THE EAST LINE OF SAID LAND, A DISTANCE OF 320.49 FEET TO A #5 REBAR AT THE NORTHEAST CORNER OF SAID LAND; THENCE SOUTH 89 DEGREES 39 MINUTES 16 SECONDS WEST, WITH THE NORTH LINE OF SAID LAND, A DISTANCE OF 845.97 FEET TO THE POINT OF BEGINNING OF THIS DESCRIPTION, CONTAINING 100.36 ACRES, MORE OR LESS.

TRACT 2 (Parcel Numbers 20-11-24-201-001.000-014, 20-11-24-126-011.000-014 and 20-11-24-201-002.000-014)

PART OF THE NORTHWEST AND NORTHEAST QUARTERS OF SECTION 24, TOWNSHIP 36 NORTH, RANGE 6 EAST, ELKHART TOWNSHIP, ELKHART COUNTY, INDIANA, SURVEYED BY RONNIE L. JUSTICE, REGISTRATION NUMBER 80900004, WITH ADVANCED LAND SURVEYING OF NORTHERN INDIANA INC., AS SHOWN ON PROJECT NUMBER 210101 CERTIFIED ON JANUARY 7, 2021, AND BEING MORE PARTICULARLY DESCRIBED AS FOLLOWS (BEARINGS IN THIS DESCRIPTION ARE BASED ON THE NORTH LINE OF THE NORTHEAST QUARTER OF SAID SECTION 24 HAVING A BEARING OF NORTH 89 DEGREES 39 MINUTES 12 SECONDS EAST); BEGINNING AT A HARRISON MONUMENT MARKING THE NORTH QUARTER CORNER OF SECTION 24, TOWNSHIP 36 NORTH, RANGE 6 EAST; THENCE NORTH 89 DEGREES 39 MINUTES 12 SECONDS EAST, ALONG THE NORTH LINE OF THE NORTHEAST QUARTER OF SAID SECTION 24, A DISTANCE OF 1320.73 FEET TO A MAG NAIL AT THE NORTHWEST CORNER OF A TRACT OF LAND CONVEYED TO THE STANLEY D. MILLER REVOCABLE TRUST DATED THE 18TH DAY OF JULY 2007; THENCE SOUTH 00 DEGREES 42 MINUTES 25 SECONDS EAST WITH THE WEST LINE OF SAID MILLER LAND, A DISTANCE OF 1979.96 FEET TO A REBAR WITH CAP (JUSTICE 900004) ON THE NORTH RIGHT OF WAY OF THE NORFOLK SOUTHERN RAILWAY COMPANY; THENCE NORTH 56 DEGREES 31 MINUTES 53 SECONDS WEST, WITH THE NORTH RIGHT OF WAY WITH THE NORFOLK SOUTHERN RAILWAY COMPANY, A DISTANCE OF 2857.74 FEET TO A REBAR FOUND AT THE SOUTHEAST CORNER OF A TRACT OF LAND CONVEYED TO KATHLEEN S. EMERY IN ELKHART COUNTY DEED RECORD 2014-08913; THENCE NORTH 00 DEGREES 43 MINUTES 38 SECONDS WEST, WITH THE EAST LINE OF SAID EMERY LAND, A DISTANCE OF 164.93 FEET TO A REBAR AT THE SOUTHWEST COMER OF A TRACT OF LAND CONVEYED TO DAVID AND SARAH LAMBRIGHT IN ELKHART COUNTY DEED RECORD 2020-05774; THENCE NORTH 89 DEGREES 40 MINUTES 10 SECONDS EAST, WITH THE SOUTH 1INE OF SAID LAMBRIGHT LAND, THE SOUTH LINE OF A TRACT OF LAND CONVEYED TO REESE SCHMUCKER IN ELKHART COUNTY DEED RECORD 2018-05528 AND THE SOUTH LINE OF A TRACT OF LAND CONVEYED TO SIX MILE LAKE INVESTMENTS, LLC IN DEED RECORD 2016-13337, A DISTANCE OF 314.95 FEET TO A REBAR AT THE SOUTHEAST CORNER OF THE SIX MILE LAKE INVESTMENTS, LLC PROPERTY; THENCE NORTH 00 DEGREES 54 MINUTES 25 SECONDS WEST, WITH THE EAST LINE OF SAID LAND, A DISTANCE OF 224.93 FEET (225 FEET RECORDED) TO A MAG NAIL ON THE NORTH LINE OF THE NORTHWEST QUARTER OF SAID SECTION 24; THENCE NORTH 89 DEGREES 40 MINUTES 30 SECONDS EAST, ALONG THE NORTH LINE OF SAID NORTHWEST QUARTER, A DISTANCE OF 729.93 FEET TO THE POINT OF BEGINNING OF THIS DESCRIPTION, CONTAINING 62.69 ACRES, MORE OR LESS.

2020 Pay 2021 Tax Rates per \$100 Assessed Valuation

EXHIBIT C

Taxing Unit	Elkhart Township	Goshen City, Elkhart Township
County	\$0.4495	\$0.4394
Township	\$0.1470	\$0.0152
School	\$1.6374	\$1.6374
Library	\$0.1234	\$0.0987
City	\$0.0000	\$1.4657
Conservancy District	\$0.0000	\$0.0000
Gross Tax Rate	\$2.3573	\$3.6811

EXHIBIT D

Parcel Information for County Road 36 Annexation Area

Parcel Number	Property Address	Owner	1/1/2020 Assessed Value	Waiver
20-11-13-200-005.000-014	County Road 36, Goshen	Ryan Thwaits	\$32,300	Yes
20-11-13-400-006.000-014	16379 County Road 36, Goshen	Ryan Thwaits	\$84,600	Yes
20-11-24-201-001.000-014	County Road 36, Goshen	Ryan Thwaits & Douglas W Thwaits & Nancy L Thwaits	\$61,600	Yes
20-11-24-126-011.000-014	County Road 36, Goshen	Ryan Thwaits & Douglas W Thwaits & Nancy L Thwaits	\$21,500	Yes
20-11-24-201-002.000-014	County Road 36, Goshen	Ryan Thwaits & Douglas W Thwaits & Nancy L Thwaits	\$1,600	Yes

EXHIBIT E

Estimated Change in Tax Bill

Estimates are provided based on property subject to the 1% tax cap rate (homestead residential), 2% tax cap rate (residential rental, non-homestead residential, and agricultural), and 3% tax cap rate (other), and no deductions or local property tax credits were taken into consideration. (Where a parcel is subject to more than one tax cap rate, the primary tax cap rate was used for the entire parcel in the calculations.) Further, no tax levies for projects approved by voters through referendum were taken into consideration. The actual 2020 pay 2021 tax bill may be more or less.

Parcel Number	1/1/2020 Assessed Value	Tax Cap Rate	Property Tax based on Tax Cap Rate	Gross Tax Bill based on Elkhart Township Tax Rate	Gross Tax Bill based on Goshen City, Elkhart Township Tax Rate	Estimated Change in Tax Bill
20-11-13-200-005.000-014	\$32,300.00	2%	\$646.00	\$761.40	\$1,189.00	No significant change until the construction of buildings in the annexation area is completed
20-11-13-400-006.000-014	\$84,600.00	2%	\$1,692.00	\$1,994.28	\$3,114.21	No significant change until the construction of buildings in the annexation area is completed.
20-11-24-201-001.000-014	\$61,600.00	2%	\$1,537.00	\$1,452.10	\$2,267.56	No significant change until the construction of buildings in the annexation area is completed.
20-11-24-126-011.000-014	\$21,500	2%	\$430.00	\$506.82	\$791.44	No significant change until the construction of buildings in the annexation area is completed.
20-11-24-201-002.000-014	\$1,600	2%	\$48.00	\$37.72	\$58.90	No significant change until the construction of buildings in the annexation area is completed.

ELRHART COUNTY RECORDER JEINHIFER L. DORIOT FILED FOR RECORD ON 06/16/2021 03:34 PM AS PRESENTED



DEVELOPMENT AGREEMENT

RECITALS

WHEREAS this agreement provides for the development of three (3) tracts of real estate in accordance with the terms and conditions set forth in this agreement. The tracts are identified as Tract 1, Tract 2 and Tract 3 on the map attached to this agreement as Exhibit A and more particularly described in Exhibit B and hereinafter referred to as "subject real estate."

WHEREAS the real estate identified as Tract 3 in Exhibits A and B is owned by Ryan Thwaits and Larry Schrock, each owning an undivided one-half (1/2) interest as tenants in common in Tract 3.

WHEREAS Ryan Thwaits owns the real estate identified as Tract 1 in Exhibits A and B. Ryan Thwaits also owns an undivided one-half (½) interest in the real estate identified as Tract 2 in Exhibits A and B together with Douglas W. Thwaits and Nancy L. Thwaits, husband and wife, who own the other undivided one-half (½) interest in Tract 2.

In consideration of mutual covenants contained in this agreement, City and Developer now agree as follows:

AUTHORITY

1

This agreement is entered into in accordance with Indiana Code §36-4-3-21.

6/14/2021 SM

TERM OF THE AGREEMENT

The term of this agreement begins upon execution of this agreement by City and Developer and upon the agreement's approval by the Goshen Common Council, the Goshen Redevelopment Commission and the Goshen Board of Public Works and Safety and ends when City and Developer have fulfilled all obligations set forth in this agreement.

DEVELOPMENT AREA DESCRIBED

- 1. This agreement concerns the development of three (3) tracts of real estate consisting of eight (8) parcels generally located along College Avenue (County Road 36), east of the railroad tracks and west of County Road 31. The tracts are identified as Tract 1, Tract 2 and Tract 3 on the map attached to this agreement as Exhibit A, and are more particularly described in Exhibit B.
- 2. The real estate identified as Tract 3 in Exhibits A and B consists of three (3) parcels of real estate located on the north side of College Avenue/County Road 36 and is currently located within the corporate limits of the City of Goshen. This real estate shall be referred to individually as the "Tract 3 real estate." Ryan Thwaits and Larry Schrock warrant that each owns an undivided one-half (½) interest as tenants in common in the Tract 3 real estate.
- 3. The real estate identified as Tract 1 in Exhibits A and B consists of two (2) parcels of real estate located on the north side of College Avenue/County Road 36 and is currently located outside the corporate limits of the City of Goshen. This real estate shall be referred to individually as the "Tract I real estate." Ryan Thwaits warrants that he is the owner of the Tract I real estate. A Petition for Annexation into the City of Goshen has been submitted for the Tract 1 real estate in the form attached hereto as Exhibit C.
- 4. The real estate identified as Tract 2 in Exhibits A and B consists of three (3) parcels of real estate located on the south side of College Avenue/County Road 36 and is currently located outside the corporate limits of the City of Goshen. This real estate shall be referred to individually as the "Tract 2 real estate." Ryan Thwaits warrants that he owns an undivided one-half (½) interest with Douglas W. Thwaits and Nancy L. Thwaits, husband and wife, who own the other undivided one-half (½) interest as tenants in common in the Tract 2 real estate. A Petition for Annexation into the City of Goshen has been submitted for the Tract 2 real estate in the form attached hereto as Exhibit C.
- 5. For the purposes of this agreement, the Tract 1 real estate, Tract 2 real estate and Tract 3 real estate may be collectively referred to as "subject real estate."

2

WATER SERVICES AND WATER BUILDING LINE CONSTRUCTION

- 1. Developer will pay City's standard water connection fee for each parcel of the subject real estate at the time that any building on such parcel is connected to the City's water system.
- 2. Developer will design, construct and maintain at Developer's expense any water building line that is necessary for the proper connection of any building on the subject real estate to City's water main.
- 3. Developer will pay City's standard fee for any water building line inspection and for any subsequent water connections on any parcel of the subject real estate.
- 4. Developer agrees to provide any proposed plans and specifications for the construction of water building lines to City's Engineering Department for review and approval before commencing construction of such building lines.
- 5. Developer will pay City's standard fees for water meters, meter horns, and any applicable taxes for any building constructed on any parcel of the subject real estate.
- Once water building lines and water mains are designed and approved for construction, City and Developer shall clearly designate which are water building lines and which are water mains. Developer shall maintain at Developer's expense all water building lines on the subject real estate. City will maintain at City's expense all water mains on the subject real estate.

WATER MAIN CONSTRUCTION

- 1. City agrees to bid, construct and provide the funding for a water main within the City's right-of-way (existing and to be acquired) of sufficient size to properly provide water to the subject real estate. The water main will be constructed along College Avenue (County Road 36) beginning at the end of the City's existing water main on College Avenue. The new water main will run under the railroad tracks, east to County Road 31, then south on County Road 31 to County Road 38, then west on County Road 38 connecting to the existing City water main on Century Drive (water main project). City agrees to complete the water main project within five hundred forty-five (545) days after the needed rights-of-way have been identified.
- 2. Other than as set forth below, the City funding for the water main loop will come from tax increment financing ("TIF") revenues from the Southeast Allocation Area ("Southeast Allocation Area") of the Redevelopment District of the City (the "District"). The amount of City's funding from the Southeast Allocation Area for the water main loop will not exceed Two Million Three Hundred Fifty Thousand Dollars (\$2,350,000). If the cost estimate for the water main project exceeds Two Million Three Hundred Fifty Thousand Dollars (\$2,350,000), the Developer can provide a design reducing the size and/or scope of the water main project so the estimated cost is

not in excess of Two Million Three Hundred Fifty Thousand Dollars (\$2,350,000). If the cost estimate exceeds Two Million Three Hundred Fifty Thousand Dollars (\$2,350,000) and the Developer is not able to provide a water main project design so the estimated cost of the modified water main project does not exceed Two Million Three Hundred Fifty Thousand Dollars (\$2,350,000), City may terminate this agreement if the water main project exceeds Two Million Three Hundred Fifty Thousand Dollars (\$2,350,000) and the City provides Developer written notice of termination within sixty (60) days of City receiving notice of the cost estimate.

- 3. Developer agrees to develop plans and specifications for the water main project described in paragraph 1 above. The Developer will pay the cost of the development plans and specifications. City will review and approve the proposed design and specifications prior to finalizing the plans and specifications. If City does not approve the design and Developer is unwilling to make the City's modifications, the agreement will terminate without further action by the parties.
- 4. City will commence the bidding process within forty-five (45) days after the plans and specifications are finalized.
- 5. No building requiring water service may be occupied until Developer has constructed the required water building lines to properly service the building at Developer's expense and City's water main extension project is completed.
- 6. Developer agrees to donate any rights-of-way or easements necessary to construct or maintain the water main to the extent that Developer owns the real estate from which the rights-of-way or easements are needed. City will acquire any rights-of-way or easements needed to construct the water main loop at City's expense other than from real estate owned by Developer.

SEWER SERVICES AND SEWER BUILDING LINE CONSTRUCTION

- 1. Developer will pay City's standard sewer connection fee for any parcel of the subject real estate at the time that any building on such a parcel is connected to the City's sewer system.
- 2. Developer will pay City's standard fee for any sewer building line inspection and for any sewer building line connection on any parcel of the subject real estate.
- 3. Developer will construct and maintain at Developer's expense any sewer building line that is necessary for the proper connection of any building to City's sewer main.
- 4. Developer agrees to provide any proposed plans and specifications for the construction of any sewer building lines to City's Engineering Department for review and approval before commencing construction of such building lines.
- 5. Developer will pay City's standard fee for any meter necessary to properly measure sewer usage.

Once sewer building lines and sewer mains are designed and approved for construction, City and Developer shall clearly designate which are sewer building lines and which are sewer mains. Developer shall maintain at Developer's expense all sewer building lines on the subject real estate. City will maintain at City's expense all sewer mains on the subject real estate.

SEWER MAIN CONSTRUCTION

- 1. City agrees to bid, construct and provide the funding for all sewer mains as well as any lift station or other appurtenant facilities needed to properly provide sewer service to the subject real estate from bond proceeds to be issued by City and purchased by Developer. City agrees to complete the sewer main construction within three hundred sixty-five (365) days after the needed rights-of-way have been identified. If the bond proceeds are not sufficient to completely fund the sewer main and other infrastructure improvements described in this agreement which are to be paid from the bond proceeds, the Developer will initially provide the additional funds. City will repay Developer for such additional funds from TIF revenues generated solely from the New Allocation Area (as defined herein) except as provided in paragraph 9 under Project Funding.
- 2. Developer agrees to develop plans and design specifications for all components of the sewer main extension. The Developer will pay the costs to develop the plans and design specifications. City will review and approve all proposed plans and design specifications prior to finalizing the plans and design specifications. If City does not approve the design and Developer is unwilling to make the City's modifications, the agreement will terminate without further action by the parties.
- 3. City will commence the bidding process to select a contractor to construct the sewer main within forty-five (45) days after the plans and design specifications are finalized.
- 4. No building requiring sewer service may be occupied until the sewer main extension project is completed or before Developer has constructed the required sewer building lines to properly service any building to connect to City sewer.
- 5. Developer agrees to donate any rights-of-way or easements necessary to construct and maintain the sewer main to the extent that Developer owns the real estate from which the rights-of-way or easements are needed. City will acquire any rights-of-way or easements needed to construct the sewer main at City's expense other than from real estate owned by Developer.
- 6. The sewer main constructed in the City's rights-of-way along College Avenue or immediately adjacent to the College Avenue rights-of-way will be a public sewer main and will be maintained at City's expense.

COLLEGE AVENUE IMPROVEMENTS, SIDEWALKS, STORM SEWER AND STORMWATER RETENTION

- 1. Except as otherwise designated by the parties after design is completed, the roads within the subject real estate will be private roads. As private roads, Developer will be responsible for all costs for the construction of such roads and for all maintenance of such roads.
- 2. Developer agrees to design at Developer's expense a ten-foot (10') sidewalk (the "Sidewalk") adjacent to College Avenue (County Road 36) beginning on the east side of the railroad tracks and extending to the eastern boundary of the subject real estate. City will review and approve the proposed design and plan specifications prior to finalization of the design and plan specifications.
- 3. City agrees to bid and construct the Sidewalk at City's expense. City will also bid, and construct curbs and gutters at City's expense for College Avenue (County Road 36) from the railroad tracks to the eastern boundary of the subject real estate.
- 4. Developer agrees to design, at Developer's expense, flood routing and control and stormwater retention, including side ditches, culverts and ponds for the subject real estate which will retain all stormwater from a National Oceanic and Atmospheric Administration (NOAA) Atlas-14 rain event. The design plans must be approved by the City Engineer and determined to be consistent with the City of Goshen Storm Water Ordinance. In addition, the stormwater plan and facilities constructed must adequately detain stormwater from the real estate north and east of the subject real estate which migrates to the subject real estate.
- 5. City agrees to construct, at City's expense, the storm water retention projects described in paragraph 4 above in an amount not to exceed Three Million Dollars (\$3,000,000) from the District's Southeast Allocation Area TIF revenues or TIF revenues from a consolidated allocation area that includes the current Southeast Allocation Area. The amount of City's funding from the Southeast Allocation Area or a consolidated allocation area, including the Southeast Allocation Area, for the storm water retention projects will not exceed Three Million Dollars (\$3,000,000). If the cost estimate for such projects exceed Three Million Dollars (\$3,000,000), the Developer can provide a design reducing the size and/or scope of the storm water retention projects so the estimated cost is not in excess of Three Million Dollars (\$3,000,000) as long as the storm water retention projects meet the requirements of paragraph 4 above. If the cost estimate exceeds Three Million Dollars (\$3,000,000) and the Developer is not able to provide a design so the estimated cost of the modified storm water retention projects does not exceed Three Million Dollars (\$3,000,000), City may terminate this agreement if City provides Developer written notice of termination within sixty (60) days of City receiving notice of the cost estimate.

- City will commence the bidding process within forty-five (45) days after plans and design specifications for the College Avenue improvements, sidewalk, storm sewer and stormwater retention areas are finalized.
- Developer agrees to donate any rights-of-way or grant any easements needed from property that Developer owns for the College Avenue road and sewer, water and stormwater utility projects. Developer specifically agrees to grant City rights-of-way adjacent to College Avenue (County Road 36) so that City has a minimum of forty feet (40°) of right-of-way measured from the centerline of College Avenue (County Road 36). Developer agrees to design the flood routing and control and stormwater retention, including side ditches, culverts and ponds, and sewer main construction so that these projects are within existing rights-of-way or easements or on the subject real estate. Developer agrees to donate such rights-of-way or easements to City.
- 8. Developer will be required to dedicate all rights-of-way and easements needed for public roads within the subject real estate. The road must have been constructed in a manner that meets all City requirements in order for City to accept the road as a public road. If City accepts dedication of the road, City will assume future maintenance of the public road.
- 9. City agrees to complete the construction of all improvements as set forth in this section within three hundred sixty-five (365) days after the needed rights-of-way have been identified.

PROJECT FINANCING

- The City, for and on behalf of the District, will issue Economic Development Revenue Bonds (the "Bonds") to be purchased by Developer, or such other individuals or entities designated by Developer, to fund the infrastructure projects listed in paragraph 2 of this section below. The financial parameters of the Bond are set forth in paragraph 6 of this section below. The Bonds will be paid by the District solely from TIF revenues generated by a separate allocation area to be comprised of the subject real estate (the "New Allocation Area"). If the TIF revenues generated by improvements in the New Allocation Area are insufficient to make the Bond payments, the City's payments to Developer will be delayed until there are sufficient TIF revenues generated from the New Allocation Area to make such payments. City will not pay a penalty or any additional interest to Developer as long as no TIF revenues generated from the New Allocation Area are used by City for any purpose other than the repayment of the Bonds.
- 2. The following infrastructure projects are to be paid from Bond proceeds which will be reimbursed from TIF revenues solely generated by the New Allocation Area for the following projects:
 - a) College Avenue roadway improvements including a ten-foot (10') sidewalk, curbs, road resurfacing, and road widening and repair.

- b) College Avenue sanitary sewer extension beginning at the end of the sanitary sewer west of the Tract 3 real estate, and extending to the east boundary of the subject real estate.
- c) Construction of public sanitary sewer mains within the subject real estate.
- d) Construction of public water mains within the subject real estate.
- e) Construction of public roads within the subject real estate.
- f) Excess water main cost, but only if TIF revenues from the New Allocation Area remain after paying for items a) through e).
- 3. In addition to the projects to be funded by Bond proceeds, City agrees to commit TIF revenues from the Southeast Allocation Area or a consolidated allocation area that includes the current Southeast Allocation Area to pay for real estate acquisition and to bid and construct the following infrastructure improvements:
 - a) Flood control routing, including side ditches, culverts, and ponds on the subject real estate and on real estate located to the south and east of the College Avenue improvements.
 - A water main loop from College Ave to County Road 31 to Kercher Road (County Road 38) to Century Drive.
- 4. These projects do not include the construction of the sanitary sewer building lines and water building lines that connect buildings on the subject real estate to public water mains and sewer mains.
- 5. Preliminary cost estimates for these infrastructure projects, which will be funded by proceeds of the Bonds are not to exceed Nine Million Two Hundred Eight Thousand Five Hundred Sixty-Five Dollars (\$9,208,565).
- 6. Based upon the TIF projections completed by Baker Tilly Municipal Advisors, LLC, Developer's committed investment will provide capacity to issue the Bonds in an aggregate principal amount that will generate net proceeds of Nine Million Four Hundred Forty-Five Thousand Dollars (\$9,445,000) that will be available to fund the projects listed in paragraph 2 of this section above. All TIF revenues generated from the New Allocation Area will be used to repay Bonds. The Bonds will have a final maturity no later than twenty (20) years after the date of issuance of the Bonds, and will bear interest at an interest rate of four percent (4%) per annum.
- 7. If the net Bond proceeds are not used entirely for the projects in paragraph 2 above, the unused Bond proceeds will be used on the project in paragraph 3, subparagraph a) above (flood control routing) or subparagraph b) above (water main loop).
- 8. All TIF revenues generated from the New Allocation Area will be used exclusively for payment of debt service on the Bonds until the Bonds are paid in full.

- 9. In addition to TIF revenues generated from development in the New Allocation Area, twenty-five percent (25%) of TIF revenues generated by future industrial development within the area east of the railroad to County Road 31, south to Kercher Road and then west to Century Drive will be used for Bond repayment if such new development substantially benefits from the infrastructure improvements funded by the Bond issued by City and purchased by Developer.
- 10. City agrees to complete the construction of all improvements set forth in this section within five hundred forty-five (545) days after the needed rights-of-way have been identified unless a shorter period of time is noted elsewhere in this agreement.

DEVELOPER'S STATE TAX CREDITS

Developer is submitting an application for State tax credits through the Indiana Economic Development Corporation (IEDC). City supports Developer's application. Developer's commitment to proceed with project is contingent upon Developer receiving Six Million Dollars (\$6,000,000) in eligible tax credits.

REAL ESTATE TAX APPEALS

Developer, and any successor in interest of the subject real estate, agrees that it will not appeal any tax assessment for any parcel of the subject real estate until the Economic Development Revenue Bond is paid in full.

FIRE HYDRANTS

Fire hydrants shall be installed within the subject real estate by Developer as the parcels are developed. Installation will be in accordance with plans acceptable to the Goshen Fire Department and the Goshen Engineering Department. The need for additional fire hydrants will be reviewed at the time that any additional building plans are approved. Fire hydrants will be installed at Developer's expense and will be maintained by Developer unless City accepts dedication of such hydrants. Developer shall provide sufficient easements or rights-of-way to allow for proper access to the hydrants and for proper maintenance of the hydrants if City accepts dedication.

DEVELOPMENT PLANS

Developer agrees to submit detailed development plans for any development on the subject real
estate to the Goshen Planning and Zoning Department, Goshen Department of Storm Water
Management and Goshen Engineering Department for review and approval.

9

 Developer agrees to comply with all City of Goshen requirements for development within a M-1 (Light Industrial) zoning district. The City will use its best efforts to expeditiously obtain the necessary approvals set forth in the prior sentence.

INFRASTRUCTURE CONSTRUCTION REQUIREMENTS

The following requirements are applicable to any construction on the subject real estate:

- 1. The construction of any water main, sewer main, water building line, sewer building line, or other appurtenant facilities, public road, private road, curb and gutter, stormwater retention or flood control structures shall be constructed in accordance with detailed plans and specifications approved in advance of construction by the Goshen City Engineer and the Goshen Board of Public Works and Safety. The City will use its best efforts to expeditiously obtain the necessary approvals set forth in the prior sentence.
- 2. Upon satisfactory completion, final inspection by the City of Goshen and approval of the Goshen Board of Public Works and Safety, the water mains, sewer mains, public roads, flood control measures and stormwater retention areas will be dedicated to and will be accepted by the City for maintenance unless otherwise provided in this agreement. At the time of dedication to the City and approval by the Board of Public Works and Safety, the City will assume the cost of maintenance of the water mains, sewer mains, public roads, flood control measures and stormwater retention areas. Any water building lines, sewer building lines, private roads or private drives constructed will not be dedicated to City and shall remain the property of Developer who shall continue to be responsible for the maintenance of such private infrastructure.
- 3. At the time of any dedication to City, all materials and facilities dedicated to City shall be clear of all liens and encumbrances. Developer shall convey good and merchantable title to all physical components of public infrastructure constructed which is to be dedicated to City.
- 4. City and Developer each agree to execute all deeds, easements, rights-of-way or other documents that are reasonably necessary, desirable or appropriate to further the projects and to provide for the future maintenance of the City's water mains, sewer mains, appurtenant facilities, public roadways or other public infrastructure.
- 5. City agrees to supply the subject real estate with water service and sewer service if Developer constructs, at Developer's own expense, water building lines and/or sewer building lines from the respective buildings to the City's water main and/or sewer main. Such building lines must be constructed in accordance with specifications approved by the Goshen City Engineer. The costs for constructing any such water building lines and/or sewer building lines by Developer on their

- parcels will be paid by Developer. Maintenance of these water building lines and sewer building lines will be at Developer's expense
- 6. Any building constructed on the subject real estate after the execution of this agreement shall be connected to the City's sewer system and water system at the expense of the owner of such real estate at the time of the construction of the building.
- 7. The parties acknowledge that construction of the water main and sewer main projects are dependent upon the cooperation of the railroad to permit boring under the railroad. The timeliness of the railroad approval is not in control of either City or Developer. The parties agree to cooperate with each other to obtain the needed permits to bore under the railroad tracks. Any railroad delay in granting such permits may affect the parties' intended time frames.

CHARGES FOR WATER AND SEWER SERVICES

The City reserves the right to modify the charges for water service and sewer service to all parcels during the term of this agreement or any extensions. It is agreed that such water rates and sewer rates shall be modified in accordance with the statutory procedures for the modification of water rates and sewer rates. The rates charged for the water and sewer services to the subject real estate by any amended water or sewer rate ordinance will be the same charges that apply to any other similarly situated property in the City of Goshen.

ANNEXATION AND EASEMENTS

- 1. The Tract 3 real estate is in the current corporate boundaries of the City of Goshen and is part of the Lippert/Dierdorff Economic Development Area and the Lippert/Dierdorff Tax Increment Financing District. The Tract 3 real estate will be removed from the Lippert/Dierdorff Tax Increment Finance District and placed in the New Allocation Area.
- 2. Developer agrees to consent to City annexing the Tract 1 real estate and Tract 2 real estate and adding the Tract 1 real estate and Tract 2 real estate to the New Allocation Area that includes the Tract 3 real estate.
- 3. City agrees to commence the annexation proceedings and the process to add the Tract 1 real estate and Tract 2 real estate to the New Allocation Area as set forth above as soon as Developer has commenced plans for construction of buildings on the Tract 1 real estate and/or Tract 2 real estate.
- 4. The annexation and adding the parcels to the New Allocation Area must commence prior to starting building construction on either the Tract 1 real estate or Tract 2 real estate.
- 5. City agrees to begin the annexation process as soon as Developer instructs City to add the Tract 1 real estate and Tract 2 real estate to the above-referenced New Allocation Area.

- 6. City agrees to begin the process to add Tract 1 real estate and Tract 2 real estate to the New Allocation Area as soon as the annexation process is commenced.
- 7. Developer agrees to commence the construction of two new manufacturing buildings and one lamination building within the New Allocation Area by December 31, 2021 and to complete such construction by December 2022.
- 8. In the event that any rights-of-way or easements to be donated to the City pursuant to this Agreement for the Tract 1, Tract 2 or Tract 3 real estate and the Developer does not own all or any portion of said tracts of real estate, Ryan Thwaits and/or Larry Schrock agree to donate any such rights-of-way or easements for all or any portion of the Tract 1, Tract 2 or Tract 3 real estate held by Ryan Thwaits and/or Larry Schrock.

WAIVER OF RIGHT TO REMONSTRATE AGAINST ANNEXATION

Developer and their successors in title and any person tapping into any of the water or sewer mains constructed as a result of this agreement, waive and release any right to remonstrate against any pending or future annexation of any of the affected real estate. This waiver is given in consideration for the right to connect into the water mains and/or sewer mains constructed and the right to receive City water and sewer services.

MISCELLANEOUS

- 1. Developer agrees that upon the sale of any portion of any of the subject real estate, Developer will advise the purchaser in writing of this agreement prior to the sale. Any successor in interest to the subject real estate assumes the obligations set forth in this agreement.
- 2. If it becomes necessary for any party to this agreement to institute litigation in order to enforce or construe the terms and provisions of this agreement, the prevailing party shall be entitled to recover its reasonable attorney's fees and costs incurred in such litigation from the non-prevailing party.
- 3. No remedy conferred upon any party to this agreement is intended to be exclusive of any other remedy provided or permitted by law, but each remedy shall be cumulative and shall be in addition to any other remedy given under the terms of this agreement or existing at law or equity. Every power or remedy provided in this agreement may be exercised concurrently or independently and as often as deemed appropriate.
- 4. This agreement shall be construed and enforced in accordance with the laws of the State of Indiana.

 The venue for any action brought by any party relating to or arising out of this agreement shall be in Elkhart County, State of Indiana.

- 5. This agreement shall be binding upon and inure to the benefit of the parties to this agreement and for all purposes shall be deemed a covenant running with the land to remain in full force and effect until all obligations under the agreement have been completed. The subject real estate will be governed by the ordinances of the City of Goshen.
- 6. This agreement contains the entire agreement between the parties respecting the matters set forth.
- 7. The City of Goshen represents that it has received the approval of this development agreement from the Goshen Common Council.

IN WITNESS WHEREOF, the parties have executed this agreement as of the dates set forth below.

City of Goshen, Indiana Goshen Common Council Last Dance, LLC

	N. A.			
By Jeremy P. Stutsman, Mayor and Presiding Officer Date:	By: Ryan Thwalts, Member Date: 6/2/2			
Goshen Board of Public Works and Safety				
By Jeremy P. Stutsman, Mayor Date:				
Goshen Redevelopment Commission				
By Vince Turner, President				

- 5. This agreement shall be binding upon and inure to the benefit of the parties to this agreement and for all purposes shall be deemed a covenant running with the land to remain in full force and effect until all obligations under the agreement have been completed. The subject real estate will be governed by the ordinances of the City of Goshen.
- 6. This agreement contains the entire agreement between the parties respecting the matters set forth.
- 7. The City of Goshen represents that it has received the approval of this development agreement from the Goshen Common Council.

IN WITNESS WHEREOF, the parties have executed this agreement as of the dates set forth below.

City of Goshen, Indiana	Last Dance, LLC
Goshen Common Council	
By Jeremy P. Stutsman, Mayor and Presiding Officer	By: Ryan Thwaits, Member
Date: June 16, 2021	Date:
Goshen Board of Public Works and Safety	
By Jeromy J. Stutsman, Mayor Date: June 14, 2021	
Goshen Redevelopment Commission	
By Vince Turner, President	

STATE OF INDIANA) \ CC.
COUNTY OF Ellehat) SS:)
Thwaits, as a Member of Last Da by me to be the person who act voluntary act for the purpose state	0 /
Witness my hand and Notarial Se	al this 2 day of
JON BART MILLER Notary Public - Sea Elkhart County - State of Commission Number NPO My Commission Expires De	Notary Public of County, Indiana
STATE OF INDIANA) COUNTY OF ELKHART)	SS:

Before me, the undersigned Notary Public in and for said County and State, personally appeared Jeremy P. Stutsman, Mayor and Presiding Officer, on behalf of the Goshen Common Council and City of Goshen, Indiana, being known to me or whose identity has been authenticated by me to be the person who acknowledged the execution of the foregoing instrument as the person's voluntary act for the purpose stated therein.

Witness my hand and Notarial Seal this day of UNC, 2021.

SHANNON MARKS
Notary Public
SEAL
State of Indiana
My Commission Expires May 17, 2024
County of Residence Elikhart
Commission Number 685467

Aday of UNC, 2021.

Printed Name:
Notary Public of ______ County, Indiana
My Commission Expires:
Commission Number: ______

STATE OF INDIANA)
) SS:
COUNTY OF ELKHART)

Before me, the undersigned Notary Public in and for said County and State, personally appeared Jeremy P. Stutsman, Mayor, on behalf of the Goshen Board of Public Works and Safety and City of Goshen, Indiana, being known to me or whose identity has been authenticated by me to be the person who acknowledged the execution of the foregoing instrument as the person's voluntary act for the purpose stated therein.

Witness my hand and Notarial Seal this 14th day of June, 2021.

SHANNON MARKS Notary Public SEAL

State of Indiana
My Commission Expires May 17, 2024
County of Residence Elkhart
Commission Number 686487

Printed Name: Shannon Marks

Notary Public of Elkhart County, Indiana My Commission Expires: May 17, 2024

Commission Number: NP0685467

STATE OF INDIANA) SS:

COUNTY OF ELKHART

Before me, the undersigned Notary Public in and for said County and State, personally appeared Vince Turner, President on behalf of the Goshen Redevelopment Commission and City of Goshen, Indiana, being known to me or whose identity has been authenticated by me to be the person who acknowledged the execution of the foregoing instrument as the person's voluntary act for the purpose stated therein.

Witness my hand and Notarial Seal this 8th day of June, 2021

CARLA J. NEWCOMER Notary Public SEAL

State of Indiana My Commission Expires June 22, 2025 County of Residence Elkhart Commission Number 701987 Printed Name Carla J. Newcomer

Notary Public of Elkhart County, Indiana My Commission Expires: June 22, 2025

Commission Number: NP0701987

This instrument was prepared by Larry A. Barkes, Goshen City Attorney, Attorney No. 3568-20, City of Goshen Legal Department, 204 East Jefferson Street, Suite 2, Goshen, Indiana 46528, (574) 533-9536.

I affirm, under the penalties for perjury, that I have taken reasonable care to redact each social security number in this document, unless required by law (Larry A. Barkes).

EXHIBIT A - DEVELOPMENT AREA

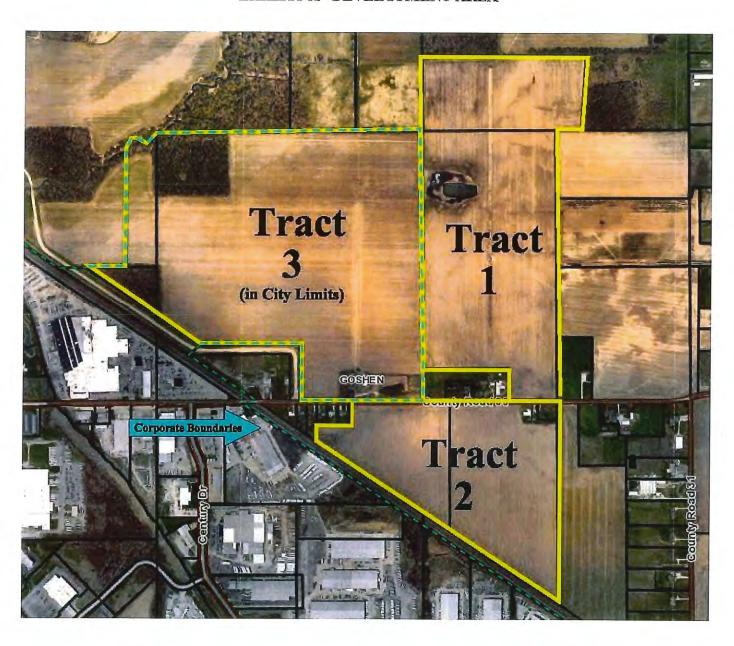


EXHIBIT B - DEVELOPMENT AREA DESCRIBED

TRACT 1 (Parcel Numbers 20-1 1-13-200-005,000-014 and 20-11-13-400-006,000-014)

A PART OF THE NORTHEAST AND SOUTHEAST QUARTERS OF SECTION 13, TOWNSHIP 36 NORTH, RANGE 6 EAST, ELKHART TOWNSHIP, ELKHART COUNTY, INDIANA, SURVEYED BY RONNIE L. JUSTICE, REGISTRATION NUMBER 80900004, WITH ADVANCED LAND SURVEYING OF NORTHERN INDIANA INC., AS SHOWN ON PROJECT NUMBER 201101 CERTIFIED ON NOVEMBER 3, 2020, AND BEING MORE PARTICULARLY DESCRIBED AS FOLLOWS (BEARINGS IN THIS DESCRIPTION ARE BASED ON THE SOUTH LINE OF THE SOUTHEAST QUARTER OF SAID SECTION 13 HAVING A BEARING OF NORTH 89 DEGREES 39 MINUTES 12 SECONDS EAST); COMMENCING AT A HARRISON MONUMENT MARKING THE SOUTHWEST CORNER OF THE SOUTHEAST OUARTER OF SECTION 13. TOWNSHIP 36 NORTH, RANGE 6 EAST; THENCE NORTH 00 DEGREES 22 MINUTES 23 SECONDS WEST WITH THE EAST LINE OF A TRACT OF LAND CONVEYED TO RYAN THWA ITS AND LARRY SCHROCK IN ELKHART COUNTY DEED RECORD 2020-11865, A DISTANCE OF 320.49 FEET TO A #5 REBAR FOUND AT THE POINT OF BEGINNING OF THIS DESCRIPTION: THENCE NORTH 00 DEGREES 22 MINUTES 23 SECONDS WEST WITH SAID LINE, A DISTANCE OF 2327.58 FEET TO A THREE QUARTER INCH REBAR FOUND AT THE NORTHWEST CORNER OF THE SOUTHEAST QUARTER OF SAID SECTION 13 AND BEING THE SOUTHEAST CORNER OF A TRACT OF LAND CONVEYED TO VERNON AND WANDA SCHLABACH IN ELKHART COUNTY DEED RECORD 2017-07742; THENCE NORTH 00 DEGREES 28 MINUTES 34 SECONDS WEST. WITH THE EAST LINE OF SAID SCHLABACH LAND, A DISTANCE OF 732.81 FEET TO A THREE QUARTER INCH REBAR AT THE SOUTHWEST CORNER OF A TRACT OF LAND CONVEYED TO DANA L. MILLER IN ELKHART COUNTY DEED RECORD 93003206; THENCE NORTH 89 DEGREES 29 MINUTES 51 SECONDS EAST WITH SAID MILLER LAND, A DISTANCE OF 1607.17 FEET TO A REBAR; THENCE SOUTH 03 DEGREES 14 MINUTES 28 SECONDS WEST, WITH SAID MILLER LAND, A DISTANCE OF 739,44 FEET TO A REBAR WITH CAP STAMPED BRADS-KO ON THE NORTH LINE OF A TRACT OF LAND CONVEYED TO SPRINGVIEW LAND HOLDINGS. LLC IN ELKHART COUNTY DEED RECORD 2019-06807; THENCE SOUTH 89 DEGREES 40 MINUTES 59 SECONDS WEST, WITH THE NORTH LINE OF SAID LAND, A DISTANCE OF 247.27 FEET TO A REBAR: THENCE SOUTH 00 DEGREES 25 MINUTES 47 SECONDS EAST, WITH THE WEST LINE OF SAID LAND, A DISTANCE OF 2021.27 FEET TO A REBAR WITH CAP STAMPED PCB AT THE NORTHWEST CORNER OF A TRACT OF LAND CONVEYED TO MOLAR MANAGEMENT, LLC IN ELKHART COUNTY DEED RECORD 2020-22405; THENCE .SOUTH 00 DEGREES 42 MINUTES 10 SECONDS EAST, WITH THE WEST LINE OF SAID LAND, A DISTANCE OF 626.09 FEET TO A SURVEY MARK SPIKE ON THE SOUTH LINE OF SAID SOUTHEAST QUARTER; THENCE SOUTH 89 DEGREES 39 MINUTES 12 SECONDS WEST, ALONG THE SOUTH LINE OF SAID SOUTHEAST OUARTER, A DISTANCE OF 472.08 FEET TO A SURVEY MARK SPIKE AT THE SOUTHEAST CORNER OF A TRACT OF LAND CONVEYED TO TRI-COUNTY LAND TRUSTEE CORPORATION IN ELKHART COUNTY DEED RECORD 2013-06108; THIENCE NORTH 00 DEGREES 20 MINUTES 44 SECONDS WEST WITH THE EAST LINE OF SAID LAND, A DISTANCE OF 320.49 FEET TO A #5 REBAR AT THE NORTHEAST CORNER OF SAID LAND; THENCE SOUTH 89 DEGREES 39 MINUTES 16 SECONDS WEST, WITH THE NORTH LINE OF SAID LAND, A DISTANCE OF 845.97 FEET TO THE POINT OF BEGINNING OF THIS DESCRIPTION, CONTAINING 100.36 ACRES, MORE OR LESS.

TRACT 2 (Parcel Numbers 20-1 1-24-201-001.000-014, 20-11-24-126-011.000-014 and 20-11-24-201-002.000-014)

PART OF THE NORTHWEST AND NORTHEAST OUARTERS OF SECTION 24. TOWNSHIP 36 NORTH, RANGE 6 EAST, ELKHART TOWNSHIP, ELKHART COUNTY, INDIANA, SURVEYED BY RONNIE L. JUSTICE, REGISTRATION NUMBER 80900004, WITH ADVANCED LAND SURVEYING OF NORTHERN INDIANA INC., AS SHOWN ON PROJECT NUMBER 210101 CERTIFIED ON JANUARY 7, 2021, AND BEING MORE PARTICULARLY DESCRIBED AS FOLLOWS (BEARINGS IN THIS DESCRIPTION ARE BASED ON THE NORTH LINE OF THE NORTHEAST QUARTER OF SAID SECTION 24 HAVING A BEARING OF NORTH 89 DEGREES 39 MINUTES 12 SECONDS EAST); BEGINNING AT A HARRISON MONUMENT MARKING THE NORTH QUARTER CORNER OF SECTION 24, TOWNSHIP 36 NORTH, RANGE 6 EAST; THENCE NORTH 89 DEGREES 39 MINUTES 12 SECONDS EAST, ALONG THE NORTH LINE OF THE NORTHEAST QUARTER OF SAID SECTION 24, A DISTANCE OF 1320.73 FEET TO A MAG NAIL AT THE NORTHWEST CORNER OF A TRACT OF LAND CONVEYED TO THE STANLEY D. MILLER REVOCABLE TRUST DATED THE 18TH DAY OF JULY 2007; THENCE SOUTH 00 DEGREES 42 MINUTES 25 SECONDS EAST WITH THE WEST LINE OF SAID MILLER LAND, A DISTANCE OF 1979.96 FEET TO A REBAR WITH CAP (JUSTICE 900004) ON THE NORTH RIGHT OF WAY OF THE NORFOLK SOUTHERN RAILWAY COMPANY; THENCE NORTH 56 DEGREES 31 MINUTES 53 SECONDS WEST, WITH THE NORTH RIGHT OF WAY WITH THE NORFOLK SOUTHERN RAILWAY COMPANY, A DISTANCE OF 2857.74 FEET TO A REBAR FOUND AT THE SOUTHEAST CORNER OF A TRACT OF LAND CONVEYED TO KATHLEEN S. EMERY IN ELKHART COUNTY DEED RECORD 2014-08913; THENCE NORTH 00 DEGREES 43 MINUTES 38 SECONDS WEST, WITH THE EAST LINE OF SAID EMERY LAND, A DISTANCE OF 164.93 FEET TO A REBAR AT THE SOUTHWEST COMER OF A TRACT OF LAND CONVEYED TO DAVID AND SARAH LAMBRIGHT IN ELKHART COUNTY DEED RECORD 2020-05774; THENCE NORTH 89 DEGREES 40 MINUTES 10 SECONDS EAST, WITH THE SOUTH 1INE OF SAID LAMBRIGHT LAND, THE SOUTH LINE OF A TRACT OF LAND CONVEYED TO REESE SCHMUCKER IN ELKHART COUNTY DEED RECORD 2018-05528 AND THE SOUTH LINE OF A TRACT OF LAND CONVEYED TO SIX MILE LAKE INVESTMENTS, LLC IN DEED RECORD 2016-13337, A DISTANCE OF 314.95 FEET TO A REBAR AT THE SOUTHEAST CORNER OF THE SIX MILE LAKE INVESTMENTS, LLC PROPERTY; THENCE NORTH 00 DEGREES 54 MINUTES 25 SECONDS WEST, WITH THE EAST LINE OF SAID LAND, A DISTANCE OF 224.93 FEET (225 FEET RECORDED) TO A MAG NAIL ON THE NORTH LINE OF THE NORTHWEST QUARTER OF SAID SECTION 24; THENCE NORTH 89 DEGREES 40 MINUTES 30 SECONDS EAST, ALONG THE NORTH LINE OF SAID NORTHWEST QUARTER, A DISTANCE OF 729,93 FEET TO THE POINT OF BEGINNING OF THIS DESCRIPTION, CONTAINING 62.69 ACRES, MORE OR LESS.

TRACT 3 (Parcel Numbers 20-11-13-300-001.000-015, 20-11-14-426-002.000-015 and 20-11-14-478-001.000-015)

Parcel 1 (Parcel Number 20-11-13-300-001.000-015)

The Southwest Quarter of Section 13, Township 36 North, Range 6 East, Elkhart Township, Elkhart County, Indiana.

EXCEPTING THEREFROM that portion lying South and West of the New York Central, containing 5 acres, more or less.

ALSO EXCEPTING the following described tract: Commencing at a stone marking the Southwest corner of Section 13, Township 36 North, Range 6 East, Elkhart County, Indiana; thence South 89 degrees 47 minutes East, along the South line of said Section, 1000.9 feet to an iron stake on the East right-of-way line of the New York Central Railroad, said iron stake being the place of beginning of this description; thence continuing South 89 degrees 47 minutes East, along the South line of said Section 13, 317.9 feet to an iron stake at the Southeast corner of the West half of the Southwest Quarter of Section 13; thence North along the East line of said West half of the Southwest Quarter of Section 13, 462.6 feet to an iron take; thence West 1001.1 feet to an iron stake on the aforesaid East right-of-way of the New York Central Railroad; thence South 55 degrees 58 minutes East along said East right-of-way line, 824.4 feet to the place of beginning.

Parcel 2 (Parcel Number 20-11-14-426-002.000-015)

A part of the Southeast Quarter of Section 14, Township 36 North, Range 6 East, 2nd Principal Meridian, Elkhart Township, Elkhart County, Indiana, being part of a tract of land conveyed to Elkhart County 4-H and Agricultural Exposition, Inc., as described in Document Number 2011-013502 in the Office of the Elkhart County Recorder, and being more particularly described as follows:

Commencing at the Southeast corner of said Section 14; thence North 0 degrees 7 minutes 2 seconds East along the East line of the Southeast Quarter of Section 14, a distance of 1323.45 feet to the Northeast corner of land conveyed to Stephen L. Fidler, Kelly J. Webb, and Karen M. Fidler as described in Deed Record 428, page 875, and also being the place of beginning of this description; thence continuing North 0 degrees 7 minutes 2 seconds East along the East line of the Southeast Quarter of Section 14 a distance of 1297.1 feet, more or less, to the center of Rock Run Creek; thence meandering Southwesterly along the centerline thread of Rock Run Creek, a distance of 400 feet more or less to a point which lies 298 feet perpendicular to the East line of the Southeast Quarter of Section 14; thence South 0 degrees 7 minutes 2 seconds West parallel with and 298 feet equidistant from the East line of the Southeast Quarter of Section 14, a distance of 1143.75 feet to the North line of said Fidler, Webb, and Fidler parcel; thence North 89 degrees 49 minutes 4 seconds East along said North line a distance of 298 feet to the place of beginning.

Parcel 3 (Parcel Number 20-11-14-478-001.000-015)

A part of the Southeast Quarter of Section 14, Township 36 North, Range 6 East, Elkhart County, Indiana, more particularly described as follows:

Commencing at a stone in the centerline of County Road Number 36, said stone marking the Southeast corner of the Southeast Quarter of Section 14, Township 36 North, Range 6 East; thence due North on an assumed bearing along the East line of the Southeast Quarter of Section 14, 671.9 feet to an iron stake on the North right of way line of the New York Central Railroad and the place of beginning of this description; thence continuing along said described bearing, 651.95 feet; thence South 89 degrees 45 minutes West, 958.8 feet to an iron stake on the North right of way line of the New York Central Railroad; thence South 55 degrees 57 minutes East along the North line of the New York Central Railroad, 1157.87 feet to the place of beginning of this description.

EXCEPTING THEREFROM the following:

A part of the Southwest Quarter of Section 13, and a part of the Southeast Quarter of Section 14, Township 36 North, Range 6 East, 2nd Principal Meridian, Elkhart Township, Elkhart County, Indiana, and being part of a tract of land conveyed to Stephen L. Fidler, Kelly J. Webb, and Karen M. Fidler, as tenants in common, each the owner of an undivided 1/3 interest as described in Deed Record 428, page 875 in the Office of the Elkhart County Recorder, and being more particularly described as follows:

Commencing at the Southwest corner of said Section 13; thence South 89 degrees 47 minutes East, along the South line of said Section 13, a distance of 1000.9 feet to an iron stake on the Easterly right-of-way line of the Pennsylvania Lines, LLC (Formerly New York Central Railroad) as described in Document Number 99-25426, said iron stake marking the Southwest corner of said Borkholder parcel; thence continuing South 89 degrees 47 minutes East on the South line of said Section 13 and the South line of said Borkholder parcel a distance of 317.9 feet to an iron stake marking the Southeast corner of said Borkholder parcel and also being the Southeast corner of the West half of the Southwest Quarter of said Section 13 and the place of beginning of this description; thence North along the East line of the West half of the Southwest Quarter of said Section 13 and the East line of said Borkholder parcel a distance of 462.6 feet to the Northeast corner of said Borkholder parcel; thence West along the North line of said Borkholder parcel, a distance of 1001.1 feet to an iron stake on the Easterly right-of-way line of said Pennsylvania Lines LLC parcel; thence North 55 degrees 57 minutes West along the Easterly right-of -way line of said Pennsylvania Lines LLC parcel, a distance of 382.8 more or less to the intersection of the West line of the Southwest Quarter of said Section 13, said intersection also being the Southeast corner of Tract 2 of said Fidler, Webb, and Fidler parcel; thence continuing North 55 degrees 57 minutes West along the Easterly right-of-way line of said Pennsylvania Lines LLC parcel, a distance of 1154.9 feet, more or less to the intersection of the North line of Tract 2 of said Fidler, Webb and Fidler parcel; thence South 89 degrees 45 minutes East along the North line of Tract 2 of said Fidler, Webb and Fidler parcel, a distance of 265.9 feet, more or less, to a point lying 150 feet perpendicular to the Easterly right-of-way line of said Pennsylvania Lines LLC parcel; thence South 55 degrees 57 minutes East parallel with and 150 feet equidistant from the Easterly right-of-way line of said Pennsylvania Lines LLC parcel, a distance of 834 feet, more or less to the East line of Tract 2 of said Fidler, Webb and Fidler parcel, also being the West line of the Southwest Quarter of said Section 13; thence continuing South 55 degrees 57 minutes East parallel with and 150 feet equidistant from the Easterly right-of-way line of said Pennsylvania Lines LLC parcel, a distance of 527.5 feet, more or less, to a point lying 100 feet perpendicular to the North line of said Borkholder parcel; thence East parallel with and 100 feet equidistant from the North line of said Borkholder parcel, a distance of 981. 7 feet, more or less, to a point lying 100 feet perpendicular to the Northerly extension of the East line of said Borkholder parcel; thence South parallel with and 100 feet equidistant from the East line and said East line extended of said Borkholder parcel a distance of 563 feet more or less to the South line of the Southwest Quarter of said Section 13; thence North 89 degrees 47 minutes West a distance of 100 feet, more or less, along the South line of the Southwest Quarter of said Section 13 to the place of beginning of this description.

PETITION FOR ANNEXATION INTO THE CITY OF GOSHEN

COMES NOW the undersigned, hereinafter collectively referred to as "Petitioner," and petitions the Goshen Common Council to annex certain real estate located outside, but contiguous to the corporate limits of the City of Goshen. In support of this Petition, the Petitioner alleges and says:

- (1) The real estate sought for annexation into the City of Goshen, hereinafter referred to as the "Subject Real Estate", is generally located on County Road 36 east of the rail road and west of County Road 31 as depicted on the map attached as Exhibit A and more particularly described in Exhibit B.
- (2) At least one-eighth (1/8) or (12.5%) of the aggregate external boundaries of the Subject Real Estate are contiguous with the corporate limits of the City of Goshen.
- (3) Petitioner represents one hundred percent (100%) of the owners of the Subject Real Estate.
- (4) Petitioner requests that the Goshen Common Council adopt an ordinance to annex the Subject Real Estate described in this petition into the City of Goshen.

- ·
_ XX
Ryan Thwaits /
Date: 24-21
Coul coll-
Douglas W. Thwaits
Date: 2-27-2/
Janey L. Thraits
Nancy L. Thwaits
Date: 2/24/21

Exhibit A




Exhibit B

TRACT 1 (Parcel 20-11-13-200-005.000-014 and 20-11-13-400-006,000-014)

A PART OF THE NORTHEAST AND SOUTHEAST QUARTERS OF SECTION 13, TOWNSHIP 36 NORTH, RANGE 6 EAST, ELKHART TOWNSHIP, ELKHART COUNTY, INDIANA, SURVEYED BY RONNIE L. JUSTICE, REGISTRATION NUMBER 80900004, WITH ADVANCED LAND SURVEYING OF NORTHERN IN DIANA INC., AS SHOWN ON PROJECT NUMBER 201101 CERTIFIED ON NOVEMBER 3, 2020, AND BEING MORE PARTICULARLY DESCRIBED AS FOLLOWS (BEARINGS IN THIS DESCRIPTION ARE BASED ON THE SOUTH LINE OF THE SOUTHEAST QUARTER OF SAID SECTION 13 HAVING A BEARING OF NORTH 89 DEGREES 39 MINUTES 12 SECONDS EAST): COMMENCING AT A HARRISON MONUMENT MARKING THE SOUTHWEST CORNER OF THE SOUTHEAST QUARTER OF SECTION 13, TOWNSHIP 36 NORTH, RANGE 6 EAST; THENCE NORTH 00 DEGREES 22 MINUTES 23 SECONDS WEST WITH THE EAST LINE OF A TRACT OF LAND CONVEYED TO RYAN THWAITS AND LARRY SCHROCK IN ELKHART COUNTY DEED RECORD 2020-11865, A DISTANCE OF 320.49 FEET TO A #5 REBAR FOUND AT THE POINT OF BEGINNING OF THIS DESCRIPTION; THENCE NORTH 00 DEGREES 22 MINUTES 23 SECONDS WEST WITH SAID LINE, A DISTANCE OF 2327.58 FEET TO A THREE QUARTER INCH REBAR FOUND AT THE NORTHWEST CORNER OF THE SOUTHEAST QUARTER OF SAID SECTION 13 AND BEING THE SOUTHEAST CORNER OF A TRACT OF LAND CONVEYED TO VERNON AND WANDA SCHLABACH IN ELKHART COUNTY DEED RECORD 2017-07742; THENCE NORTH 00 DEGREES 28 MINUTES 34 SECONDS WEST, WITH THE EAST LINE OF SAID SCHLABACH LAND, A DISTANCE OF 732.81 FEET TO A THREE QUARTER INCH REBAR AT THE SOUTHWEST CORNER OF A TRACT OF LAND CONVEYED TO DANA L. MILLER IN ELKHART COUNTY DEED RECORD 93003206; THENCE NORTH 89 DEGREES 29 MINUTES 51 SECONDS EAST WITH SAID MILLER LAND, A DISTANCE OF 1607.17 FEET TO A REBAR; THENCE SOUTH 03 DEGREES 14 MINUTES 28 SECONDS WEST, WITH SAID MILLER LAND, A DISTANCE OF 739.44 FEET TO A REBAR WITH CAP STAMPED BRADS-KO ON THE NORTH LINE OF A TRACT OF LAND CONVEYED TO SPRINGVIEW LAND HOLDINGS, LLC IN ELKHART COUNTY DEED RECORD 2019-06807; THENCE SOUTH 89 DEGREES 40 MINUTES 59 SECONDS WEST, WITH THE NORTH LINE OF SAID LAND, A DISTANCE OF 247.27 FEET TO A REBAR; THENCE SOUTH 00 DEGREES 25 MINUTES 47 SECONDS EAST, WITH THE WEST LINE OF SAID LAND, A DISTANCE OF 2021.27 FEET TO A REBAR WITH CAP STAMPED PCB AT THE NORTHWEST CORNER OF A TRACT OF LAND CONVEYED TO MOLAR MANAGEMENT, LLC IN ELKHART COUNTY DEED RECORD 2020-22405; THENCE SOUTH 00 DEGREES 42 MINUTES 10 SECONDS EAST, WITH THE WEST LINE OF SAID LAND, A DISTANCE OF 626.09 FEET TO A SURVEY MARK SPIKE ON THE SOUTH LINE OF SAID SOUTHEAST QUARTER; THENCE SOUTH 89 DEGREES 39 MINUTES 12 SECONDS WEST, ALONG THE SOUTH LINE OF SAID SOUTHEAST QUARTER, A DISTANCE OF 472.08 FEET TO A SURVEY MARK SPIKE AT THE SOUTHEAST CORNER OF A TRACT OF LAND CONVEYED TO TRI-COUNTY LAND TRUSTEE CORPORATION IN ELKHART COUNTY DEED RECORD 2013-06108; THENCE NORTH 00 DEGREES 20 MINUTES 44 SECONDS WEST WITH THE EAST LINE OF SAID LAND, A DISTANCE OF 320.49 FBET TO A #5 REBAR AT THE NORTHEAST CORNER OF SAID LAND: THENCE SOUTH 89 DEGREES 39 MINUTES 16 SECONDS WEST, WITH THE NORTH LINE OF

SAID LAND, A DISTANCE OF 845,97 FEET TO THE POINT OF BEGINNING OF THIS DESCRIPTION, CONTAINING 100.36 ACRES, MORE OR LESS.

TRACT 2 (20-11-24-201-001.000-014, 20-11-24-126-011.000-014 and 20-11-24-201-002.000-014)

Part of the Northwest and Northeast Quarters of Section 24, Township 36 North, Range 6 East, Elkhart Township, Elkhart County, Indiana, surveyed by Ronnie L. Justice, Registration Number 80900004, with Advanced Land Surveying of Northern Indiana Inc., as shown on Project Number 210101 certified on January 7, 2021, and being more particularly described as follows (bearings in this description are based on the north line of the Northeast Quarter of said Section 24 having a bearing of North 89 degrees 39 minutes 12 seconds East): Beginning at a Harrison monument marking the North Quarter corner of Section 24, Township 36 North, Range 6 Bast; thence North 89 degrees 39 minutes 12 seconds East, along the north line of the Northeast Quarter of said Section 24, a distance of 1320.73 feet to a mag nail at the northwest corner of a tract of land conveyed to the Stanley D. Miller Revocable Trust dated the 18th day of July 2007; thence South 00 degrees 42 minutes 25 seconds East with the west line of said Miller land, a distance of 1979.96 feet to a rebar with cap (Justice 900004) on the north right of way of the Norfolk Southern Railway Company; thence North 56 degrees 31 minutes 53 seconds West, with the north right of way with the Norfolk Southern Railway Company, a distance of 2857.74 feet to a rehar found at the southeast corner of a tract of land conveyed to Kathleen S. Emery in Elkhart County Deed Record 2014-08913; thence North 00 degrees 43 minutes 38 seconds West, with the east line of said Emery land, a distance of 164,93 feet to a rebar at the southwest corner of a tract of land conveyed to David and Sarah Lambright in Eikhart County Deed Record 2020-05774; thence North 89 degrees 40 minutes 10 seconds East, with the south line of said Lambright land, the south line of a tract of land conveyed to Reese Schmucker in Elkhart County Deed Record 2018-05528 and the south line of a tract of land conveyed to Six Mile Lake Investments, LLC in Deed Record 2016-13337, a distance of 314.95 feet to a rebar at the southeast corner of the Six Mile Lake Investments, LLC property, thence North 00 degrees 54 minutes 25 seconds West, with the east line of said land, a distance of 224.93 feet (225 feet recorded) to a mag nail on the north line of the Northwest Quarter of said Section 24; thence North 89 degrees 40 minutes 30 seconds East, along the north line of said Northwest Quarter, a distance of 729.93 feet to the point of beginning of this description, containing 62.69 acres, more or less.

ORDINANCE 5090

County Road 36 Annexation

WHEREAS pursuant to Indiana Code § 36-4-3-5.1, one hundred percent (100%) of the landowners have filed a Petition for Annexation into the City of Goshen and requested the Goshen Common Council adopt an ordinance to annex the real estate as identified on the map attached to this ordinance as Exhibit A, hereinafter referred to as the "Annexation Area."

WHEREAS at least one-fourth (1/4) of the aggregate external boundaries of the Annexation Area are contiguous with the corporate limits of the City of Goshen.

WHEREAS the Annexation Area is or will be zoned commercial, business or industrial uses.

WHEREAS a written fiscal plan and policy has been developed for the Annexation Area and adopted by resolution of the Goshen Common Council.

WHEREAS pursuant to notice given, the Goshen Common Council conducted a public hearing in which all interested parties were given the opportunity to testify on the proposed annexation.

NOW, THEREFORE, BE IT ORDAINED by the Goshen Common Council that:

SECTION 1 Annexation Area Described; Acreage

- (A) The real estate generally located along both the north and south sides of County Road 36, west of County Road 31 and east of the railroad as identified on the map attached to this ordinance as Exhibit A, and more particularly described in Exhibit B, is annexed to the City of Goshen, Indiana and included within the City's corporate boundaries. The real estate depicted in Exhibit A and described in Exhibit B shall hereinafter be referred to as the "Annexation Area."
- (B) The Annexation Area also includes any public highway and rights-of-way of the public highway that are contiguous to the Annexation Area to the extent required by Indiana Code § 36-4-3-2.5. Such public highways include County Road 36.
- (C) The total acreage of the Annexation Area is approximately 163 acres, more or less.

SECTION 2 Zoning

The Annexation Area will be zoned as M-1 Industrial District (Light Industrial) upon the effective date of annexation into the City of Goshen.

SECTION 3 Council District

The Annexation Area is assigned to Goshen City Council District Five.

SECTION 4 Effective Date

The effective date of the annexation of the real estate described in Section 1 shall be at least thirty (30) days after the adoption of the annexation ordinance and publication of notice, and upon the filing and recording of the ordinance pursuant to Indiana Code § 36-4-3-22(a).

SECTION 5 Filing and Recording of Ordinance

This ordinance shall be filed with the Auditor of Elkhart County, the Circuit Court Clerk of Elkhart County, the Board of Registration of Elkhart County, the Office of the Secretary of State, and the Office of Census Data established by Indiana Code § 2-5-1.1-12, and recorded in the Office of the Elkhart County Recorder pursuant to Indiana Code § 36-4-3-22.

[Continued on next page.]

County Road 36 Annexation Area Map

EXHIBIT A

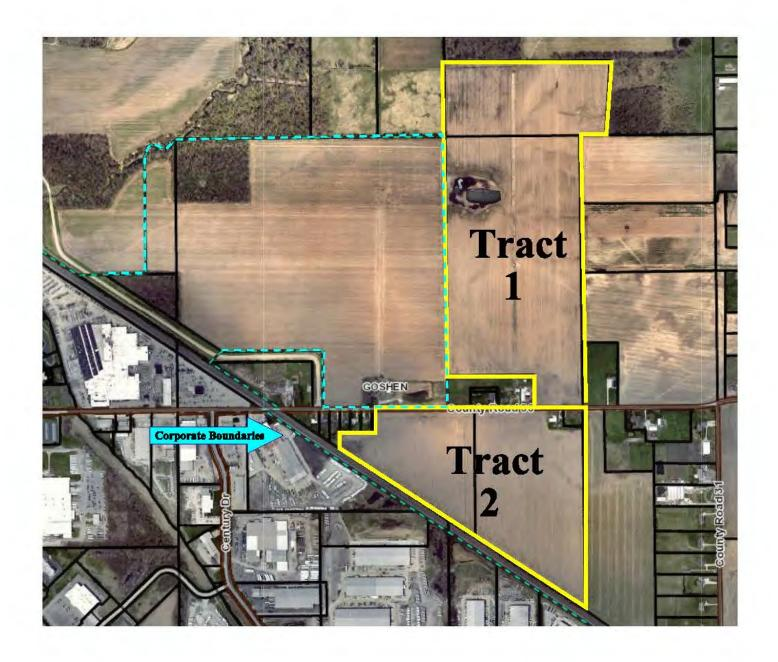


EXHIBIT B

County Road 36 Annexation Area Described

TRACT 1 (Parcel Numbers 20-1 1-13-200-005.000-014 and 20-11-13-400-006.000-014)

A PART OF THE NORTHEAST AND SOUTHEAST QUARTERS OF SECTION 13, TOWNSHIP 36 NORTH, RANGE 6 EAST, ELKHART TOWNSHIP, ELKHART COUNTY, INDIANA, SURVEYED BY RONNIE L. JUSTICE, REGISTRATION NUMBER 80900004, WITH ADVANCED LAND SURVEYING OF NORTHERN INDIANA INC., AS SHOWN ON PROJECT NUMBER 201101 CERTIFIED ON NOVEMBER 3, 2020, AND BEING MORE PARTICULARLY DESCRIBED AS FOLLOWS (BEARINGS IN THIS DESCRIPTION ARE BASED ON THE SOUTH LINE OF THE SOUTHEAST QUARTER OF SAID SECTION 13 HAVING A BEARING OF NORTH 89 DEGREES 39 MINUTES 12 SECONDS EAST); COMMENCING AT A HARRISON MONUMENT MARKING THE SOUTHWEST CORNER OF THE SOUTHEAST QUARTER OF SECTION 13, TOWNSHIP 36 NORTH, RANGE 6 EAST; THENCE NORTH 00 DEGREES 22 MINUTES 23 SECONDS WEST WITH THE EAST LINE OF A TRACT OF LAND CONVEYED TO RYAN THWAITS AND LARRY SCHROCK IN ELKHART COUNTY DEED RECORD 2020-11865, A DISTANCE OF 320.49 FEET TO A #5 REBAR FOUND AT THE POINT OF BEGINNING OF THIS DESCRIPTION; THENCE NORTH 00 DEGREES 22 MINUTES 23 SECONDS WEST WITH SAID LINE, A DISTANCE OF 2327.58 FEET TO A THREE QUARTER INCH REBAR FOUND AT THE NORTHWEST CORNER OF THE SOUTHEAST QUARTER OF SAID SECTION 13 AND BEING THE SOUTHEAST CORNER OF A TRACT OF LAND CONVEYED TO VERNON AND WANDA SCHLABACH IN ELKHART COUNTY DEED RECORD 2017-07742; THENCE NORTH 00 DEGREES 28 MINUTES 34 SECONDS WEST, WITH THE EAST LINE OF SAID SCHLABACH LAND, A DISTANCE OF 732.81 FEET TO A THREE QUARTER INCH REBAR AT THE SOUTHWEST CORNER OF A TRACT OF LAND CONVEYED TO DANA L. MILLER IN ELKHART COUNTY DEED RECORD 93003206; THENCE NORTH 89 DEGREES 29 MINUTES 51 SECONDS EAST WITH SAID MILLER LAND, A DISTANCE OF 1607.17 FEET TO A REBAR; THENCE SOUTH 03 DEGREES 14 MINUTES 28 SECONDS WEST, WITH SAID MILLER LAND, A DISTANCE OF 739.44 FEET TO A REBAR WITH CAP STAMPED BRADS-KO ON THE NORTH LINE OF A TRACT OF LAND CONVEYED TO SPRINGVIEW LAND HOLDINGS, LLC IN ELKHART COUNTY DEED RECORD 2019-06807; THENCE SOUTH 89 DEGREES 40 MINUTES 59 SECONDS WEST, WITH THE NORTH LINE OF SAID LAND, A DISTANCE OF 247.27 FEET TO A REBAR; THENCE SOUTH 00 DEGREES 25 MINUTES 47 SECONDS EAST, WITH THE WEST LINE OF SAID LAND, A DISTANCE OF 2021.27 FEET TO A REBAR WITH CAP STAMPED PCB AT THE NORTHWEST CORNER OF A TRACT OF LAND CONVEYED TO MOLAR MANAGEMENT, LLC IN ELKHART COUNTY DEED RECORD 2020-22405; THENCE .SOUTH 00 DEGREES 42 MINUTES 10 SECONDS EAST, WITH THE WEST LINE OF SAID LAND, A DISTANCE OF 626.09 FEET TO A SURVEY MARK SPIKE ON THE SOUTH LINE OF SAID SOUTHEAST QUARTER; THENCE SOUTH 89 DEGREES 39 MINUTES 12 SECONDS WEST, ALONG THE SOUTH LINE OF SAID SOUTHEAST QUARTER, A DISTANCE OF 472.08 FEET TO A SURVEY MARK SPIKE AT THE SOUTHEAST CORNER OF A TRACT OF LAND CONVEYED TO TRI-COUNTY LAND TRUSTEE CORPORATION IN ELKHART COUNTY DEED RECORD 2013-06108; THIENCE NORTH 00 DEGREES 20 MINUTES 44 SECONDS WEST WITH THE EAST LINE OF SAID LAND, A DISTANCE OF 320.49 FEET TO A #5 REBAR AT THE NORTHEAST CORNER OF SAID LAND; THENCE SOUTH 89 DEGREES 39 MINUTES 16 SECONDS WEST, WITH THE NORTH LINE OF SAID LAND, A DISTANCE OF 845.97 FEET TO THE POINT OF BEGINNING OF THIS DESCRIPTION, CONTAINING 100.36 ACRES, MORE OR LESS.

TRACT 2 (Parcel Numbers 20-1 1-24-201-001.000-014, 20-11-24-126-011.000-014 and 20-11-24-201-002.000-014)

PART OF THE NORTHWEST AND NORTHEAST QUARTERS OF SECTION 24, TOWNSHIP 36 NORTH, RANGE 6 EAST, ELKHART TOWNSHIP, ELKHART COUNTY, INDIANA, SURVEYED BY RONNIE L. JUSTICE, REGISTRATION NUMBER 80900004, WITH ADVANCED LAND SURVEYING OF NORTHERN INDIANA INC., AS SHOWN ON PROJECT NUMBER 210101 CERTIFIED ON JANUARY 7, 2021, AND BEING MORE PARTICULARLY DESCRIBED AS FOLLOWS (BEARINGS IN THIS DESCRIPTION ARE BASED ON THE NORTH LINE OF THE NORTHEAST QUARTER OF SAID SECTION 24 HAVING A BEARING OF NORTH 89 DEGREES 39 MINUTES 12 SECONDS EAST); BEGINNING AT A HARRISON MONUMENT MARKING THE NORTH QUARTER CORNER OF SECTION 24, TOWNSHIP 36 NORTH, RANGE 6 EAST; THENCE NORTH 89 DEGREES 39 MINUTES 12 SECONDS EAST, ALONG THE NORTH LINE OF THE NORTHEAST QUARTER OF SAID SECTION 24, A DISTANCE OF 1320.73 FEET TO A MAG NAIL AT THE NORTHWEST CORNER OF A TRACT OF LAND CONVEYED TO THE STANLEY D. MILLER REVOCABLE TRUST DATED THE 18TH DAY OF JULY 2007; THENCE SOUTH 00 DEGREES 42 MINUTES 25 SECONDS EAST WITH THE WEST LINE OF SAID MILLER LAND, A DISTANCE OF 1979.96 FEET TO A REBAR WITH CAP (JUSTICE 900004) ON THE NORTH RIGHT OF WAY OF THE NORFOLK SOUTHERN RAILWAY COMPANY; THENCE NORTH 56 DEGREES 31 MINUTES 53 SECONDS WEST, WITH THE NORTH RIGHT OF WAY WITH THE NORFOLK SOUTHERN RAILWAY COMPANY, A DISTANCE OF 2857.74 FEET TO A REBAR FOUND AT THE SOUTHEAST CORNER OF A TRACT OF LAND CONVEYED TO KATHLEEN S. EMERY IN ELKHART COUNTY DEED RECORD 2014-08913; THENCE NORTH 00 DEGREES 43 MINUTES 38 SECONDS WEST, WITH THE EAST LINE OF SAID EMERY LAND, A DISTANCE OF 164.93 FEET TO A REBAR AT THE SOUTHWEST COMER OF A TRACT OF LAND CONVEYED TO DAVID AND SARAH LAMBRIGHT IN ELKHART COUNTY DEED RECORD 2020-05774; THENCE NORTH 89 DEGREES 40 MINUTES 10 SECONDS EAST, WITH THE SOUTH 1INE OF SAID LAMBRIGHT LAND, THE SOUTH LINE OF A TRACT OF LAND CONVEYED TO REESE SCHMUCKER IN ELKHART COUNTY DEED RECORD 2018-05528 AND THE SOUTH LINE OF A TRACT OF LAND CONVEYED TO SIX MILE LAKE INVESTMENTS, LLC IN DEED RECORD 2016-13337, A DISTANCE OF 314.95 FEET TO A REBAR AT THE SOUTHEAST CORNER OF THE SIX MILE LAKE INVESTMENTS, LLC PROPERTY; THENCE NORTH 00 DEGREES 54 MINUTES 25 SECONDS WEST, WITH THE EAST LINE OF SAID LAND, A DISTANCE OF 224.93 FEET (225 FEET RECORDED) TO A MAG NAIL ON THE NORTH LINE OF THE NORTHWEST QUARTER OF SAID SECTION 24; THENCE NORTH 89 DEGREES 40 MINUTES 30 SECONDS EAST, ALONG THE NORTH LINE OF SAID NORTHWEST QUARTER, A DISTANCE OF 729.93 FEET TO THE POINT OF BEGINNING OF THIS DESCRIPTION, CONTAINING 62.69 ACRES, MORE OR LESS.

PASSED by the Goshen Common Council on	, 2021.
ATTESTED:	Jeremy P, Stutsman, Presiding Officer
Richard R. Aguirre, Clerk-Treasurer	
PRESENTED to the Mayor of the City of Goshen	on, 2021, at
a.m./p.m.	
	Richard R. Aguirre, Clerk-Treasurer
APPROVED and ADOPTED on	, 2021.
	Jeremy P. Stutsman, Mayor

This ordinance prepared by Shannon Marks, City of Goshen Legal Department, 204 East Jefferson Street, Suite 2, Goshen, Indiana 46528.

I affirm, under the penalties for perjury, that I have taken reasonable care to redact each social security number in this document, unless required by law (Shannon Marks).

ORDINANCE 5092

Additional Appropriations for the 2021 Budget

WHEREAS, it has been determined that it is now necessary to appropriate more money than was appropriated in the annual budget; and

Now, THEREFORE, be it ordained by the Common Council of the City of Goshen, Elkhart County, Indiana, that for the expenses of the taxing unit the following additional sums of money are hereby appropriated out the funds named and for the purposes specified, subject to the laws governing the same:

General Fund 101-510-07-445.0201	BD Works / Other Equipm	ent \$1,138,00	0
Public Safety LOIT 249-520-00-445.0200	PS LOIT / Motor Vehicle	\$300,00	0
PASSED BY THE COM	IMON COUNCIL on the	day of, 2021	
		Jeremy P. Stutsman, Presiding	g Officer
ATTESTRichard R. A	guirre Clerk-Treasurer		
Presented to the Mayor of the City of Goshen, Indiana, on the day of, 2021			
		Richard R. Aguirre, Clerk-Tre	easurer
APPROVED and ADC	PTED on the day of	, 2021	
		Jeremy P. Stutsman, Mayor	